

USACE Contract: Contract No. W912BU23C0002

**WMI Contract #:** 13220115

Date/Time & Loc: 24 May 2023 @ 1000 hrs., Rehoboth Municipal Complex, 2<sup>nd</sup> floor Caucus Room 229 Rehoboth Ave. Rehoboth Beach, DE 19971

Join Microsoft Teams Meeting: Meeting ID: 243 690 532 190 Passcode: 3uiSyB

<u>Principle Attendees:</u> USACE, WMI, Rehoboth/Dewey/Bethany/South Bethany/Fenwick Officials, DNREC, ER&M, Walters, Tide, Seismic, OHI

Sign-in Sheet: Has everyone present signed in? Who is on the call? (Record Names)

#### Updated Dredge Schedule:

- RN Weeks went off site 5/20. Will not return.
- BEL & Mag on site and discharging to Dewey Beach WX pending.
- RB anticipating arriving May 31<sup>st</sup> (WX pending)

6/10/2023

6/2/2023

5/15/2023

Bethany


Outfalls

South Bethany

6/17/2023

6/5/2023

#### (USACE will be notified on any schedule changes)



6/27/2023

6/18/2023

5/30/2023

7/16/2023

6/24/2023

6/1/2023

17

16

## <u>Holiday Shut down</u>

- Friday 26<sup>th</sup>
  - Stop dredging at 00:00 (possible earlier due to WX)
  - o Break down and consolidate equipment from 00:00 to 08:00
- Monday 29<sup>th</sup>
  - $\circ$   $\;$  Rebuild the line and prep equipment 18:00  $\;$
  - Resume dredging operations 18:00 and discharge in the late evening hours.
- <u>Rehoboth</u>
  - Staging area consolidated along the fence line
    - Leaving a lane for cars to loop around the lot.
    - We would like to open as much of the lot as possible
    - WMI staging on the beach will be b/w 158+00-160+50 (no access closures)
    - Walters Equipment staged on the beach just north of the ADA crossover.
      - With orange fencing and no access closures
- <u>Fenwick</u>
  - Equipment consolidated and secure with orange fence on either side of the Bayard St.
    - All access will be open
- <u>Surveys</u>
  - o Pre-shutdown surveys conducted on Fri morning
  - Post-shutdown surveys will be conducted on Monday morning
  - o Surveys of crossovers

## Action Items since previous progress meeting:

- Dewey Beach Template. Submitted and approved
- RFP 0004 is in review by USACE.

## **Mobilization**

- Mob of Fenwick Island completed
  - State made WMI aware no more equipment can be moved through this access
  - Damage to asphalt directly in front on vehicular beach access at north end of parking lot. Weeks will work with the state to coordinate payment for repairs
  - Fenwick Access (Southern project limits) will be used for Port-o-lets and fuel.
    - Could we have the matts at this access removed to prevent damage?
    - Would it be possible to cone off 4-5 spaces to ensure trucks can get to fuel cubes and bathrooms?
  - o Any additional equipment will be mobilization through S. Bethany access
    - WMI will make all parties aware when these activities are taking place.

## <u>Survey</u>

| Rehoboth Beach BD Quantities              |               |         |
|-------------------------------------------|---------------|---------|
|                                           |               | Pay CYS |
| Before Dredge Quantity                    |               | 269,132 |
| 40+00 to 42+00 Post-Storm Refill Quantity |               | 7,415   |
| Repump 47+00 - 43+00                      |               | 10,572  |
|                                           | Totals        | 287,119 |
|                                           | Pad Accretion | 9,739   |
| Before Dredge Quantity minus accretion    |               | 277,380 |

| Rehoboth Beach Total Quantities            |               |         |
|--------------------------------------------|---------------|---------|
|                                            |               | Pay QTY |
| Rehoboth Beach - North End (47+00 - 26+00) |               | 196,432 |
| Rehoboth Beach - South End (47+00 - 65+00) |               | 71,059  |
| Pre-Storm to Post-Storm Ads 42+00 - 40+00  |               | 7,415   |
| Repump 47+00 - 43+00                       |               | 10,572  |
|                                            | Totals        | 285,477 |
|                                            | Pad Accretion | 9,739   |
| Before Dredge Quantity minus accretion     |               | 275,738 |

- Dewey surveys
  - o BD's to date: Sta. 134+00 to 169+23
  - $\circ~$  AD's to date: Sta. 152+00 161+00 & 166+00 169+23
    - Conducting ADs today for 162+00 165+00
    - Pad 147+00 -151+00
  - Current BD volume 184,963 yd<sup>3</sup>
  - Current AD Volume to Date: 97,731 yd<sup>3</sup>
- Fenwick BD Surveys
  - Sta. 00+00 to 55+00
    - BDs will be updated as needed
  - Current BD volume: 210,926 yd<sup>3</sup>

## **Beachfill & Dredging**

- Rehoboth Beach:
  - Subline Landing: 47+50
    - $\circ$   $\;$  Anticipated removal for June 1st weather pending
    - This line will be put in place in S. Bethany. WMI will make everyone aware of operations being conducted.
    - Total Loads Delivered: 191
- > Dewey Beach:
  - Subline is laid at Sta 150+75. Currently discharging
  - Discharge Location: Top: 163+90 & Bottom: 163+00
  - Beach Access Closures: Van Dyke & Carson
  - BE Loads to Date (as of 7am): 22
  - RN Loads to Date (as of 7am): 2
  - MAG Loads to Date (as of 7am): 26
  - Total Loads Delivered to Date: 50

## Fenwick Island beach:

- Subline is laid at Sta. 27+50.
- Line was repaired and tested. Ready for operations after the Holiday.

## **Crossovers**

- RFI-0004 was submitted regarding number of compaction test. In review by USACE
- Preparatory Phase:
  - Prep Meeting: TBD (prior to start-up)
  - ERM standing by to order materials until after the holiday.
  - Anticipating beginning work 2<sup>nd</sup> week in June.

## <u>Outfalls</u>

- WMI and Walters continue to ensure all outfalls/groins are protected with minimum of 5.0' of coverage.
- WMI and Walters continue to maintain the outfalls ends and ensure they are flowing.
- Initial meeting conducted yesterday (5/24)
- Walters completed VA. St outfall 5/19
  - o Survey onsite today
- Walters is currently conducting operations at the MD street outfall
  - Will complete after the holiday

## **Structure Monitoring**

• Monitors are in place and collecting data in Fenwick, Dewey, and Rehoboth beaches.

## Environmental Concerns

- Bird monitoring surveys being conducted daily in Dewey and Fenwick
- No sighting of piping plovers to date. All Reports being submitted daily with QC report.
- Bird monitor will check both work sites to spec requirements.
- Dredge Drag heads are being inspected after every load. No MEC or Endangered wildlife reported to date.

## <u>OHI (MEC)</u>

- OHI (MEC) Techs are onsite, working 3-8hr our shifts, conducting 24-hour coverage on both sites.
- Second team of Techs are onsite in Dewey until operations resume in Fenwick.
- Day box has 8 items in Rehoboth.
  - USACE OESS and OHI coordinated and witnessed the pick-up of all MEC from the day box on 5/24. Currently day box is empty.

## Sand Fence, Dune Grass Planting, Demob

- Began operations in Dewey removing post and rail fencing along the toe of dune.
- Preparatory Phase:
  - Prep Meeting: TBD

## Site Safety

- Inspections for the month of May are at 100%
- Security at both locations 24hrs.
  - WMI will check all staging areas over the holiday to ensure security fence is intact.
- STDL is up to date. There are 1 deficiency.
  - Mirror ordered & arrived. Installing today

## Discuss other business, as appropriate:

• Parking Bethany



USACE Contract: Contract No. W912BU23C0002

**WMI Contract #:** 13220115

Date/Time & Loc: 24 May 2023 @ 1000 hrs., Rehoboth Municipal Complex, 2<sup>nd</sup> floor Caucus Room 229 Rehoboth Ave. Rehoboth Beach, DE 19971

Join Microsoft Teams Meeting: Meeting ID: 243 690 532 190 Passcode: 3uiSyB

<u>Principle Attendees:</u> USACE, WMI, Rehoboth/Dewey/Bethany/South Bethany/Fenwick Officials, DNREC, ER&M, Walters, Tide, Seismic, OHI

Sign-in Sheet: Has everyone present signed in? Who is on the call? (Record Names)

#### Updated Dredge Schedule:

- RN Weeks went off site 5/20. Will not return.
- BEL & Mag on site and discharging to Dewey Beach WX pending.
- RB anticipating arriving May 31<sup>st</sup> (WX pending)

6/10/2023

6/2/2023

5/15/2023

Bethany


Outfalls

South Bethany

6/17/2023

6/5/2023

#### (USACE will be notified on any schedule changes)



6/27/2023

6/18/2023

5/30/2023

7/16/2023

6/24/2023

6/1/2023

17

16

## <u>Holiday Shut down</u>

- Friday 26<sup>th</sup>
  - Stop dredging at 00:00 (possible earlier due to WX)
  - o Break down and consolidate equipment from 00:00 to 08:00
- Monday 29<sup>th</sup>
  - $\circ$   $\;$  Rebuild the line and prep equipment 18:00  $\;$
  - Resume dredging operations 18:00 and discharge in the late evening hours.
- <u>Rehoboth</u>
  - Staging area consolidated along the fence line
    - Leaving a lane for cars to loop around the lot.
    - We would like to open as much of the lot as possible
    - WMI staging on the beach will be b/w 158+00-160+50 (no access closures)
    - Walters Equipment staged on the beach just north of the ADA crossover.
      - With orange fencing and no access closures
- <u>Fenwick</u>
  - Equipment consolidated and secure with orange fence on either side of the Bayard St.
    - All access will be open
- <u>Surveys</u>
  - o Pre-shutdown surveys conducted on Fri morning
  - Post-shutdown surveys will be conducted on Monday morning
  - o Surveys of crossovers

## Action Items since previous progress meeting:

- Dewey Beach Template. Submitted and approved
- RFP 0004 is in review by USACE.

## **Mobilization**

- Mob of Fenwick Island completed
  - State made WMI aware no more equipment can be moved through this access
  - Damage to asphalt directly in front on vehicular beach access at north end of parking lot. Weeks will work with the state to coordinate payment for repairs
  - Fenwick Access (Southern project limits) will be used for Port-o-lets and fuel.
    - Could we have the matts at this access removed to prevent damage?
    - Would it be possible to cone off 4-5 spaces to ensure trucks can get to fuel cubes and bathrooms?
  - o Any additional equipment will be mobilization through S. Bethany access
    - WMI will make all parties aware when these activities are taking place.

## <u>Survey</u>

| Rehoboth Beach BD Quantities              |               |         |
|-------------------------------------------|---------------|---------|
|                                           |               | Pay CYS |
| Before Dredge Quantity                    |               | 269,132 |
| 40+00 to 42+00 Post-Storm Refill Quantity |               | 7,415   |
| Repump 47+00 - 43+00                      |               | 10,572  |
|                                           | Totals        | 287,119 |
|                                           | Pad Accretion | 9,739   |
| Before Dredge Quantity minus accretion    |               | 277,380 |

| Rehoboth Beach Total Quantities            |               |         |
|--------------------------------------------|---------------|---------|
|                                            |               | Pay QTY |
| Rehoboth Beach - North End (47+00 - 26+00) |               | 196,432 |
| Rehoboth Beach - South End (47+00 - 65+00) |               | 71,059  |
| Pre-Storm to Post-Storm Ads 42+00 - 40+00  |               | 7,415   |
| Repump 47+00 - 43+00                       |               | 10,572  |
|                                            | Totals        | 285,477 |
|                                            | Pad Accretion | 9,739   |
| Before Dredge Quantity minus accretion     |               | 275,738 |

- Dewey surveys
  - o BD's to date: Sta. 134+00 to 169+23
  - $\circ~$  AD's to date: Sta. 152+00 161+00 & 166+00 169+23
    - Conducting ADs today for 162+00 165+00
    - Pad 147+00 -151+00
  - Current BD volume 184,963 yd<sup>3</sup>
  - Current AD Volume to Date: 97,731 yd<sup>3</sup>
- Fenwick BD Surveys
  - Sta. 00+00 to 55+00
    - BDs will be updated as needed
  - Current BD volume: 210,926 yd<sup>3</sup>

## **Beachfill & Dredging**

- Rehoboth Beach:
  - Subline Landing: 47+50
    - $\circ$   $\;$  Anticipated removal for June 1st weather pending
    - This line will be put in place in S. Bethany. WMI will make everyone aware of operations being conducted.
    - Total Loads Delivered: 191
- > Dewey Beach:
  - Subline is laid at Sta 150+75. Currently discharging
  - Discharge Location: Top: 163+90 & Bottom: 163+00
  - Beach Access Closures: Van Dyke & Carson
  - BE Loads to Date (as of 7am): 22
  - RN Loads to Date (as of 7am): 2
  - MAG Loads to Date (as of 7am): 26
  - Total Loads Delivered to Date: 50

## Fenwick Island beach:

- Subline is laid at Sta. 27+50.
- Line was repaired and tested. Ready for operations after the Holiday.

## **Crossovers**

- RFI-0004 was submitted regarding number of compaction test. In review by USACE
- Preparatory Phase:
  - Prep Meeting: TBD (prior to start-up)
  - ERM standing by to order materials until after the holiday.
  - Anticipating beginning work 2<sup>nd</sup> week in June.

## <u>Outfalls</u>

- WMI and Walters continue to ensure all outfalls/groins are protected with minimum of 5.0' of coverage.
- WMI and Walters continue to maintain the outfalls ends and ensure they are flowing.
- Initial meeting conducted yesterday (5/24)
- Walters completed VA. St outfall 5/19
  - o Survey onsite today
- Walters is currently conducting operations at the MD street outfall
  - Will complete after the holiday

## **Structure Monitoring**

• Monitors are in place and collecting data in Fenwick, Dewey, and Rehoboth beaches.

## Environmental Concerns

- Bird monitoring surveys being conducted daily in Dewey and Fenwick
- No sighting of piping plovers to date. All Reports being submitted daily with QC report.
- Bird monitor will check both work sites to spec requirements.
- Dredge Drag heads are being inspected after every load. No MEC or Endangered wildlife reported to date.

## <u>OHI (MEC)</u>

- OHI (MEC) Techs are onsite, working 3-8hr our shifts, conducting 24-hour coverage on both sites.
- Second team of Techs are onsite in Dewey until operations resume in Fenwick.
- Day box has 8 items in Rehoboth.
  - USACE OESS and OHI coordinated and witnessed the pick-up of all MEC from the day box on 5/24. Currently day box is empty.

## Sand Fence, Dune Grass Planting, Demob

- Began operations in Dewey removing post and rail fencing along the toe of dune.
- Preparatory Phase:
  - Prep Meeting: TBD

## Site Safety

- Inspections for the month of May are at 100%
- Security at both locations 24hrs.
  - WMI will check all staging areas over the holiday to ensure security fence is intact.
- STDL is up to date. There are 1 deficiency.
  - Mirror ordered & arrived. Installing today

## Discuss other business, as appropriate:

• Parking Bethany



USACE Contract: Contract No. W912BU23C0002

**WMI Contract #:** 13220115

Date/Time & Loc: 24 May 2023 @ 1000 hrs., Rehoboth Municipal Complex, 2<sup>nd</sup> floor Caucus Room 229 Rehoboth Ave. Rehoboth Beach, DE 19971

Join Microsoft Teams Meeting: Meeting ID: 243 690 532 190 Passcode: 3uiSyB

<u>Principle Attendees:</u> USACE, WMI, Rehoboth/Dewey/Bethany/South Bethany/Fenwick Officials, DNREC, ER&M, Walters, Tide, Seismic, OHI

Sign-in Sheet: Has everyone present signed in? Who is on the call? (Record Names)

#### Updated Dredge Schedule:

- RN Weeks went off site 5/20. Will not return.
- BEL & Mag on site and discharging to Dewey Beach WX pending.
- RB anticipating arriving May 31<sup>st</sup> (WX pending)

6/10/2023

6/2/2023

5/15/2023

Bethany


Outfalls

South Bethany

6/17/2023

6/5/2023

#### (USACE will be notified on any schedule changes)



6/27/2023

6/18/2023

5/30/2023

7/16/2023

6/24/2023

6/1/2023

17

16

## <u>Holiday Shut down</u>

- Friday 26<sup>th</sup>
  - Stop dredging at 00:00 (possible earlier due to WX)
  - o Break down and consolidate equipment from 00:00 to 08:00
- Monday 29<sup>th</sup>
  - $\circ$   $\;$  Rebuild the line and prep equipment 18:00  $\;$
  - Resume dredging operations 18:00 and discharge in the late evening hours.
- <u>Rehoboth</u>
  - Staging area consolidated along the fence line
    - Leaving a lane for cars to loop around the lot.
    - We would like to open as much of the lot as possible
    - WMI staging on the beach will be b/w 158+00-160+50 (no access closures)
    - Walters Equipment staged on the beach just north of the ADA crossover.
      - With orange fencing and no access closures
- <u>Fenwick</u>
  - Equipment consolidated and secure with orange fence on either side of the Bayard St.
    - All access will be open
- <u>Surveys</u>
  - o Pre-shutdown surveys conducted on Fri morning
  - Post-shutdown surveys will be conducted on Monday morning
  - o Surveys of crossovers

## Action Items since previous progress meeting:

- Dewey Beach Template. Submitted and approved
- RFP 0004 is in review by USACE.

## **Mobilization**

- Mob of Fenwick Island completed
  - State made WMI aware no more equipment can be moved through this access
  - Damage to asphalt directly in front on vehicular beach access at north end of parking lot. Weeks will work with the state to coordinate payment for repairs
  - Fenwick Access (Southern project limits) will be used for Port-o-lets and fuel.
    - Could we have the matts at this access removed to prevent damage?
    - Would it be possible to cone off 4-5 spaces to ensure trucks can get to fuel cubes and bathrooms?
  - o Any additional equipment will be mobilization through S. Bethany access
    - WMI will make all parties aware when these activities are taking place.

## <u>Survey</u>

| Rehoboth Beach BD Quantities              |               |         |
|-------------------------------------------|---------------|---------|
|                                           |               | Pay CYS |
| Before Dredge Quantity                    |               | 269,132 |
| 40+00 to 42+00 Post-Storm Refill Quantity |               | 7,415   |
| Repump 47+00 - 43+00                      |               | 10,572  |
|                                           | Totals        | 287,119 |
|                                           | Pad Accretion | 9,739   |
| Before Dredge Quantity minus accretion    |               | 277,380 |

| Rehoboth Beach Total Quantities            |               |         |
|--------------------------------------------|---------------|---------|
|                                            |               | Pay QTY |
| Rehoboth Beach - North End (47+00 - 26+00) |               | 196,432 |
| Rehoboth Beach - South End (47+00 - 65+00) |               | 71,059  |
| Pre-Storm to Post-Storm Ads 42+00 - 40+00  |               | 7,415   |
| Repump 47+00 - 43+00                       |               | 10,572  |
|                                            | Totals        | 285,477 |
|                                            | Pad Accretion | 9,739   |
| Before Dredge Quantity minus accretion     |               | 275,738 |

- Dewey surveys
  - o BD's to date: Sta. 134+00 to 169+23
  - $\circ~$  AD's to date: Sta. 152+00 161+00 & 166+00 169+23
    - Conducting ADs today for 162+00 165+00
    - Pad 147+00 -151+00
  - Current BD volume 184,963 yd<sup>3</sup>
  - Current AD Volume to Date: 97,731 yd<sup>3</sup>
- Fenwick BD Surveys
  - Sta. 00+00 to 55+00
    - BDs will be updated as needed
  - Current BD volume: 210,926 yd<sup>3</sup>

## **Beachfill & Dredging**

- Rehoboth Beach:
  - Subline Landing: 47+50
    - $\circ$   $\;$  Anticipated removal for June 1st weather pending
    - This line will be put in place in S. Bethany. WMI will make everyone aware of operations being conducted.
    - Total Loads Delivered: 191
- > Dewey Beach:
  - Subline is laid at Sta 150+75. Currently discharging
  - Discharge Location: Top: 163+90 & Bottom: 163+00
  - Beach Access Closures: Van Dyke & Carson
  - BE Loads to Date (as of 7am): 22
  - RN Loads to Date (as of 7am): 2
  - MAG Loads to Date (as of 7am): 26
  - Total Loads Delivered to Date: 50

## Fenwick Island beach:

- Subline is laid at Sta. 27+50.
- Line was repaired and tested. Ready for operations after the Holiday.

## **Crossovers**

- RFI-0004 was submitted regarding number of compaction test. In review by USACE
- Preparatory Phase:
  - Prep Meeting: TBD (prior to start-up)
  - ERM standing by to order materials until after the holiday.
  - Anticipating beginning work 2<sup>nd</sup> week in June.

## <u>Outfalls</u>

- WMI and Walters continue to ensure all outfalls/groins are protected with minimum of 5.0' of coverage.
- WMI and Walters continue to maintain the outfalls ends and ensure they are flowing.
- Initial meeting conducted yesterday (5/24)
- Walters completed VA. St outfall 5/19
  - o Survey onsite today
- Walters is currently conducting operations at the MD street outfall
  - Will complete after the holiday

## **Structure Monitoring**

• Monitors are in place and collecting data in Fenwick, Dewey, and Rehoboth beaches.

## Environmental Concerns

- Bird monitoring surveys being conducted daily in Dewey and Fenwick
- No sighting of piping plovers to date. All Reports being submitted daily with QC report.
- Bird monitor will check both work sites to spec requirements.
- Dredge Drag heads are being inspected after every load. No MEC or Endangered wildlife reported to date.

## <u>OHI (MEC)</u>

- OHI (MEC) Techs are onsite, working 3-8hr our shifts, conducting 24-hour coverage on both sites.
- Second team of Techs are onsite in Dewey until operations resume in Fenwick.
- Day box has 8 items in Rehoboth.
  - USACE OESS and OHI coordinated and witnessed the pick-up of all MEC from the day box on 5/24. Currently day box is empty.

## Sand Fence, Dune Grass Planting, Demob

- Began operations in Dewey removing post and rail fencing along the toe of dune.
- Preparatory Phase:
  - Prep Meeting: TBD

## Site Safety

- Inspections for the month of May are at 100%
- Security at both locations 24hrs.
  - WMI will check all staging areas over the holiday to ensure security fence is intact.
- STDL is up to date. There are 1 deficiency.
  - Mirror ordered & arrived. Installing today

## Discuss other business, as appropriate:

• Parking Bethany



USACE Contract: Contract No. W912BU23C0002

**WMI Contract #:** 13220115

Date/Time & Loc: 24 May 2023 @ 1000 hrs., Rehoboth Municipal Complex, 2<sup>nd</sup> floor Caucus Room 229 Rehoboth Ave. Rehoboth Beach, DE 19971

Join Microsoft Teams Meeting: Meeting ID: 243 690 532 190 Passcode: 3uiSyB

<u>Principle Attendees:</u> USACE, WMI, Rehoboth/Dewey/Bethany/South Bethany/Fenwick Officials, DNREC, ER&M, Walters, Tide, Seismic, OHI

Sign-in Sheet: Has everyone present signed in? Who is on the call? (Record Names)

#### Updated Dredge Schedule:

- RN Weeks went off site 5/20. Will not return.
- BEL & Mag on site and discharging to Dewey Beach WX pending.
- RB anticipating arriving May 31<sup>st</sup> (WX pending)

6/10/2023

6/2/2023

5/15/2023

Bethany


Outfalls

South Bethany

6/17/2023

6/5/2023

#### (USACE will be notified on any schedule changes)



6/27/2023

6/18/2023

5/30/2023

7/16/2023

6/24/2023

6/1/2023

17

16

## <u>Holiday Shut down</u>

- Friday 26<sup>th</sup>
  - Stop dredging at 00:00 (possible earlier due to WX)
  - o Break down and consolidate equipment from 00:00 to 08:00
- Monday 29<sup>th</sup>
  - $\circ$   $\;$  Rebuild the line and prep equipment 18:00  $\;$
  - Resume dredging operations 18:00 and discharge in the late evening hours.
- <u>Rehoboth</u>
  - Staging area consolidated along the fence line
    - Leaving a lane for cars to loop around the lot.
    - We would like to open as much of the lot as possible
    - WMI staging on the beach will be b/w 158+00-160+50 (no access closures)
    - Walters Equipment staged on the beach just north of the ADA crossover.
      - With orange fencing and no access closures
- <u>Fenwick</u>
  - Equipment consolidated and secure with orange fence on either side of the Bayard St.
    - All access will be open
- <u>Surveys</u>
  - o Pre-shutdown surveys conducted on Fri morning
  - Post-shutdown surveys will be conducted on Monday morning
  - o Surveys of crossovers

## Action Items since previous progress meeting:

- Dewey Beach Template. Submitted and approved
- RFP 0004 is in review by USACE.

## **Mobilization**

- Mob of Fenwick Island completed
  - State made WMI aware no more equipment can be moved through this access
  - Damage to asphalt directly in front on vehicular beach access at north end of parking lot. Weeks will work with the state to coordinate payment for repairs
  - Fenwick Access (Southern project limits) will be used for Port-o-lets and fuel.
    - Could we have the matts at this access removed to prevent damage?
    - Would it be possible to cone off 4-5 spaces to ensure trucks can get to fuel cubes and bathrooms?
  - o Any additional equipment will be mobilization through S. Bethany access
    - WMI will make all parties aware when these activities are taking place.

## <u>Survey</u>

| Rehoboth Beach BD Quantities              |               |         |
|-------------------------------------------|---------------|---------|
|                                           |               | Pay CYS |
| Before Dredge Quantity                    |               | 269,132 |
| 40+00 to 42+00 Post-Storm Refill Quantity |               | 7,415   |
| Repump 47+00 - 43+00                      |               | 10,572  |
|                                           | Totals        | 287,119 |
|                                           | Pad Accretion | 9,739   |
| Before Dredge Quantity minus accretion    |               | 277,380 |

| Rehoboth Beach Total Quantities            |               |         |
|--------------------------------------------|---------------|---------|
|                                            |               | Pay QTY |
| Rehoboth Beach - North End (47+00 - 26+00) |               | 196,432 |
| Rehoboth Beach - South End (47+00 - 65+00) |               | 71,059  |
| Pre-Storm to Post-Storm Ads 42+00 - 40+00  |               | 7,415   |
| Repump 47+00 - 43+00                       |               | 10,572  |
|                                            | Totals        | 285,477 |
|                                            | Pad Accretion | 9,739   |
| Before Dredge Quantity minus accretion     |               | 275,738 |

- Dewey surveys
  - o BD's to date: Sta. 134+00 to 169+23
  - $\circ~$  AD's to date: Sta. 152+00 161+00 & 166+00 169+23
    - Conducting ADs today for 162+00 165+00
    - Pad 147+00 -151+00
  - Current BD volume 184,963 yd<sup>3</sup>
  - Current AD Volume to Date: 97,731 yd<sup>3</sup>
- Fenwick BD Surveys
  - Sta. 00+00 to 55+00
    - BDs will be updated as needed
  - Current BD volume: 210,926 yd<sup>3</sup>

## **Beachfill & Dredging**

- Rehoboth Beach:
  - Subline Landing: 47+50
    - $\circ$   $\;$  Anticipated removal for June 1st weather pending
    - This line will be put in place in S. Bethany. WMI will make everyone aware of operations being conducted.
    - Total Loads Delivered: 191
- > Dewey Beach:
  - Subline is laid at Sta 150+75. Currently discharging
  - Discharge Location: Top: 163+90 & Bottom: 163+00
  - Beach Access Closures: Van Dyke & Carson
  - BE Loads to Date (as of 7am): 22
  - RN Loads to Date (as of 7am): 2
  - MAG Loads to Date (as of 7am): 26
  - Total Loads Delivered to Date: 50

## Fenwick Island beach:

- Subline is laid at Sta. 27+50.
- Line was repaired and tested. Ready for operations after the Holiday.

## **Crossovers**

- RFI-0004 was submitted regarding number of compaction test. In review by USACE
- Preparatory Phase:
  - Prep Meeting: TBD (prior to start-up)
  - ERM standing by to order materials until after the holiday.
  - Anticipating beginning work 2<sup>nd</sup> week in June.

## <u>Outfalls</u>

- WMI and Walters continue to ensure all outfalls/groins are protected with minimum of 5.0' of coverage.
- WMI and Walters continue to maintain the outfalls ends and ensure they are flowing.
- Initial meeting conducted yesterday (5/24)
- Walters completed VA. St outfall 5/19
  - o Survey onsite today
- Walters is currently conducting operations at the MD street outfall
  - Will complete after the holiday

## **Structure Monitoring**

• Monitors are in place and collecting data in Fenwick, Dewey, and Rehoboth beaches.

## Environmental Concerns

- Bird monitoring surveys being conducted daily in Dewey and Fenwick
- No sighting of piping plovers to date. All Reports being submitted daily with QC report.
- Bird monitor will check both work sites to spec requirements.
- Dredge Drag heads are being inspected after every load. No MEC or Endangered wildlife reported to date.

## <u>OHI (MEC)</u>

- OHI (MEC) Techs are onsite, working 3-8hr our shifts, conducting 24-hour coverage on both sites.
- Second team of Techs are onsite in Dewey until operations resume in Fenwick.
- Day box has 8 items in Rehoboth.
  - USACE OESS and OHI coordinated and witnessed the pick-up of all MEC from the day box on 5/24. Currently day box is empty.

## Sand Fence, Dune Grass Planting, Demob

- Began operations in Dewey removing post and rail fencing along the toe of dune.
- Preparatory Phase:
  - Prep Meeting: TBD

## Site Safety

- Inspections for the month of May are at 100%
- Security at both locations 24hrs.
  - WMI will check all staging areas over the holiday to ensure security fence is intact.
- STDL is up to date. There are 1 deficiency.
  - Mirror ordered & arrived. Installing today

## Discuss other business, as appropriate:

• Parking Bethany



USACE Contract: Contract No. W912BU23C0002

**WMI Contract #:** 13220115

Date/Time & Loc: 24 May 2023 @ 1000 hrs., Rehoboth Municipal Complex, 2<sup>nd</sup> floor Caucus Room 229 Rehoboth Ave. Rehoboth Beach, DE 19971

Join Microsoft Teams Meeting: Meeting ID: 243 690 532 190 Passcode: 3uiSyB

<u>Principle Attendees:</u> USACE, WMI, Rehoboth/Dewey/Bethany/South Bethany/Fenwick Officials, DNREC, ER&M, Walters, Tide, Seismic, OHI

Sign-in Sheet: Has everyone present signed in? Who is on the call? (Record Names)

#### Updated Dredge Schedule:

- RN Weeks went off site 5/20. Will not return.
- BEL & Mag on site and discharging to Dewey Beach WX pending.
- RB anticipating arriving May 31<sup>st</sup> (WX pending)

6/10/2023

6/2/2023

5/15/2023

Bethany


Outfalls

South Bethany

6/17/2023

6/5/2023

#### (USACE will be notified on any schedule changes)



6/27/2023

6/18/2023

5/30/2023

7/16/2023

6/24/2023

6/1/2023

17

16

## <u>Holiday Shut down</u>

- Friday 26<sup>th</sup>
  - Stop dredging at 00:00 (possible earlier due to WX)
  - o Break down and consolidate equipment from 00:00 to 08:00
- Monday 29<sup>th</sup>
  - $\circ$   $\;$  Rebuild the line and prep equipment 18:00  $\;$
  - Resume dredging operations 18:00 and discharge in the late evening hours.
- <u>Rehoboth</u>
  - Staging area consolidated along the fence line
    - Leaving a lane for cars to loop around the lot.
    - We would like to open as much of the lot as possible
    - WMI staging on the beach will be b/w 158+00-160+50 (no access closures)
    - Walters Equipment staged on the beach just north of the ADA crossover.
      - With orange fencing and no access closures
- <u>Fenwick</u>
  - Equipment consolidated and secure with orange fence on either side of the Bayard St.
    - All access will be open
- <u>Surveys</u>
  - o Pre-shutdown surveys conducted on Fri morning
  - Post-shutdown surveys will be conducted on Monday morning
  - o Surveys of crossovers

## Action Items since previous progress meeting:

- Dewey Beach Template. Submitted and approved
- RFP 0004 is in review by USACE.

## **Mobilization**

- Mob of Fenwick Island completed
  - State made WMI aware no more equipment can be moved through this access
  - Damage to asphalt directly in front on vehicular beach access at north end of parking lot. Weeks will work with the state to coordinate payment for repairs
  - Fenwick Access (Southern project limits) will be used for Port-o-lets and fuel.
    - Could we have the matts at this access removed to prevent damage?
    - Would it be possible to cone off 4-5 spaces to ensure trucks can get to fuel cubes and bathrooms?
  - o Any additional equipment will be mobilization through S. Bethany access
    - WMI will make all parties aware when these activities are taking place.

## <u>Survey</u>

| Rehoboth Beach BD Quantities              |               |         |
|-------------------------------------------|---------------|---------|
|                                           |               | Pay CYS |
| Before Dredge Quantity                    |               | 269,132 |
| 40+00 to 42+00 Post-Storm Refill Quantity |               | 7,415   |
| Repump 47+00 - 43+00                      |               | 10,572  |
|                                           | Totals        | 287,119 |
|                                           | Pad Accretion | 9,739   |
| Before Dredge Quantity minus accretion    |               | 277,380 |

| Rehoboth Beach Total Quantities            |               |         |
|--------------------------------------------|---------------|---------|
|                                            |               | Pay QTY |
| Rehoboth Beach - North End (47+00 - 26+00) |               | 196,432 |
| Rehoboth Beach - South End (47+00 - 65+00) |               | 71,059  |
| Pre-Storm to Post-Storm Ads 42+00 - 40+00  |               | 7,415   |
| Repump 47+00 - 43+00                       |               | 10,572  |
|                                            | Totals        | 285,477 |
|                                            | Pad Accretion | 9,739   |
| Before Dredge Quantity minus accretion     |               | 275,738 |

- Dewey surveys
  - o BD's to date: Sta. 134+00 to 169+23
  - $\circ~$  AD's to date: Sta. 152+00 161+00 & 166+00 169+23
    - Conducting ADs today for 162+00 165+00
    - Pad 147+00 -151+00
  - Current BD volume 184,963 yd<sup>3</sup>
  - Current AD Volume to Date: 97,731 yd<sup>3</sup>
- Fenwick BD Surveys
  - Sta. 00+00 to 55+00
    - BDs will be updated as needed
  - Current BD volume: 210,926 yd<sup>3</sup>

## **Beachfill & Dredging**

- Rehoboth Beach:
  - Subline Landing: 47+50
    - $\circ$   $\;$  Anticipated removal for June 1st weather pending
    - This line will be put in place in S. Bethany. WMI will make everyone aware of operations being conducted.
    - Total Loads Delivered: 191
- > Dewey Beach:
  - Subline is laid at Sta 150+75. Currently discharging
  - Discharge Location: Top: 163+90 & Bottom: 163+00
  - Beach Access Closures: Van Dyke & Carson
  - BE Loads to Date (as of 7am): 22
  - RN Loads to Date (as of 7am): 2
  - MAG Loads to Date (as of 7am): 26
  - Total Loads Delivered to Date: 50

## Fenwick Island beach:

- Subline is laid at Sta. 27+50.
- Line was repaired and tested. Ready for operations after the Holiday.

## **Crossovers**

- RFI-0004 was submitted regarding number of compaction test. In review by USACE
- Preparatory Phase:
  - Prep Meeting: TBD (prior to start-up)
  - ERM standing by to order materials until after the holiday.
  - Anticipating beginning work 2<sup>nd</sup> week in June.

## <u>Outfalls</u>

- WMI and Walters continue to ensure all outfalls/groins are protected with minimum of 5.0' of coverage.
- WMI and Walters continue to maintain the outfalls ends and ensure they are flowing.
- Initial meeting conducted yesterday (5/24)
- Walters completed VA. St outfall 5/19
  - o Survey onsite today
- Walters is currently conducting operations at the MD street outfall
  - Will complete after the holiday

## **Structure Monitoring**

• Monitors are in place and collecting data in Fenwick, Dewey, and Rehoboth beaches.

## Environmental Concerns

- Bird monitoring surveys being conducted daily in Dewey and Fenwick
- No sighting of piping plovers to date. All Reports being submitted daily with QC report.
- Bird monitor will check both work sites to spec requirements.
- Dredge Drag heads are being inspected after every load. No MEC or Endangered wildlife reported to date.

## <u>OHI (MEC)</u>

- OHI (MEC) Techs are onsite, working 3-8hr our shifts, conducting 24-hour coverage on both sites.
- Second team of Techs are onsite in Dewey until operations resume in Fenwick.
- Day box has 8 items in Rehoboth.
  - USACE OESS and OHI coordinated and witnessed the pick-up of all MEC from the day box on 5/24. Currently day box is empty.

## Sand Fence, Dune Grass Planting, Demob

- Began operations in Dewey removing post and rail fencing along the toe of dune.
- Preparatory Phase:
  - Prep Meeting: TBD

## Site Safety

- Inspections for the month of May are at 100%
- Security at both locations 24hrs.
  - WMI will check all staging areas over the holiday to ensure security fence is intact.
- STDL is up to date. There are 1 deficiency.
  - Mirror ordered & arrived. Installing today

## Discuss other business, as appropriate:

• Parking Bethany



USACE Contract: Contract No. W912BU23C0002

**WMI Contract #:** 13220115

Date/Time & Loc: 24 May 2023 @ 1000 hrs., Rehoboth Municipal Complex, 2<sup>nd</sup> floor Caucus Room 229 Rehoboth Ave. Rehoboth Beach, DE 19971

Join Microsoft Teams Meeting: Meeting ID: 243 690 532 190 Passcode: 3uiSyB

<u>Principle Attendees:</u> USACE, WMI, Rehoboth/Dewey/Bethany/South Bethany/Fenwick Officials, DNREC, ER&M, Walters, Tide, Seismic, OHI

Sign-in Sheet: Has everyone present signed in? Who is on the call? (Record Names)

#### Updated Dredge Schedule:

- RN Weeks went off site 5/20. Will not return.
- BEL & Mag on site and discharging to Dewey Beach WX pending.
- RB anticipating arriving May 31<sup>st</sup> (WX pending)

6/10/2023

6/2/2023

5/15/2023

Bethany


Outfalls

South Bethany

6/17/2023

6/5/2023

#### (USACE will be notified on any schedule changes)



6/27/2023

6/18/2023

5/30/2023

7/16/2023

6/24/2023

6/1/2023

17

16

## <u>Holiday Shut down</u>

- Friday 26<sup>th</sup>
  - Stop dredging at 00:00 (possible earlier due to WX)
  - o Break down and consolidate equipment from 00:00 to 08:00
- Monday 29<sup>th</sup>
  - $\circ$   $\;$  Rebuild the line and prep equipment 18:00  $\;$
  - Resume dredging operations 18:00 and discharge in the late evening hours.
- <u>Rehoboth</u>
  - Staging area consolidated along the fence line
    - Leaving a lane for cars to loop around the lot.
    - We would like to open as much of the lot as possible
    - WMI staging on the beach will be b/w 158+00-160+50 (no access closures)
    - Walters Equipment staged on the beach just north of the ADA crossover.
      - With orange fencing and no access closures
- <u>Fenwick</u>
  - Equipment consolidated and secure with orange fence on either side of the Bayard St.
    - All access will be open
- <u>Surveys</u>
  - o Pre-shutdown surveys conducted on Fri morning
  - Post-shutdown surveys will be conducted on Monday morning
  - o Surveys of crossovers

## Action Items since previous progress meeting:

- Dewey Beach Template. Submitted and approved
- RFP 0004 is in review by USACE.

## **Mobilization**

- Mob of Fenwick Island completed
  - State made WMI aware no more equipment can be moved through this access
  - Damage to asphalt directly in front on vehicular beach access at north end of parking lot. Weeks will work with the state to coordinate payment for repairs
  - Fenwick Access (Southern project limits) will be used for Port-o-lets and fuel.
    - Could we have the matts at this access removed to prevent damage?
    - Would it be possible to cone off 4-5 spaces to ensure trucks can get to fuel cubes and bathrooms?
  - o Any additional equipment will be mobilization through S. Bethany access
    - WMI will make all parties aware when these activities are taking place.

## <u>Survey</u>

| Rehoboth Beach BD Quantities              |               |         |
|-------------------------------------------|---------------|---------|
|                                           |               | Pay CYS |
| Before Dredge Quantity                    |               | 269,132 |
| 40+00 to 42+00 Post-Storm Refill Quantity |               | 7,415   |
| Repump 47+00 - 43+00                      |               | 10,572  |
|                                           | Totals        | 287,119 |
|                                           | Pad Accretion | 9,739   |
| Before Dredge Quantity minus accretion    |               | 277,380 |

| Rehoboth Beach Total Quantities            |               |         |
|--------------------------------------------|---------------|---------|
|                                            |               | Pay QTY |
| Rehoboth Beach - North End (47+00 - 26+00) |               | 196,432 |
| Rehoboth Beach - South End (47+00 - 65+00) |               | 71,059  |
| Pre-Storm to Post-Storm Ads 42+00 - 40+00  |               | 7,415   |
| Repump 47+00 - 43+00                       |               | 10,572  |
|                                            | Totals        | 285,477 |
|                                            | Pad Accretion | 9,739   |
| Before Dredge Quantity minus accretion     |               | 275,738 |

- Dewey surveys
  - o BD's to date: Sta. 134+00 to 169+23
  - $\circ~$  AD's to date: Sta. 152+00 161+00 & 166+00 169+23
    - Conducting ADs today for 162+00 165+00
    - Pad 147+00 -151+00
  - Current BD volume 184,963 yd<sup>3</sup>
  - Current AD Volume to Date: 97,731 yd<sup>3</sup>
- Fenwick BD Surveys
  - Sta. 00+00 to 55+00
    - BDs will be updated as needed
  - Current BD volume: 210,926 yd<sup>3</sup>

## **Beachfill & Dredging**

- Rehoboth Beach:
  - Subline Landing: 47+50
    - $\circ$   $\;$  Anticipated removal for June 1st weather pending
    - This line will be put in place in S. Bethany. WMI will make everyone aware of operations being conducted.
    - Total Loads Delivered: 191
- > Dewey Beach:
  - Subline is laid at Sta 150+75. Currently discharging
  - Discharge Location: Top: 163+90 & Bottom: 163+00
  - Beach Access Closures: Van Dyke & Carson
  - BE Loads to Date (as of 7am): 22
  - RN Loads to Date (as of 7am): 2
  - MAG Loads to Date (as of 7am): 26
  - Total Loads Delivered to Date: 50

## Fenwick Island beach:

- Subline is laid at Sta. 27+50.
- Line was repaired and tested. Ready for operations after the Holiday.

## **Crossovers**

- RFI-0004 was submitted regarding number of compaction test. In review by USACE
- Preparatory Phase:
  - Prep Meeting: TBD (prior to start-up)
  - ERM standing by to order materials until after the holiday.
  - Anticipating beginning work 2<sup>nd</sup> week in June.

## <u>Outfalls</u>

- WMI and Walters continue to ensure all outfalls/groins are protected with minimum of 5.0' of coverage.
- WMI and Walters continue to maintain the outfalls ends and ensure they are flowing.
- Initial meeting conducted yesterday (5/24)
- Walters completed VA. St outfall 5/19
  - o Survey onsite today
- Walters is currently conducting operations at the MD street outfall
  - Will complete after the holiday

## **Structure Monitoring**

• Monitors are in place and collecting data in Fenwick, Dewey, and Rehoboth beaches.

## Environmental Concerns

- Bird monitoring surveys being conducted daily in Dewey and Fenwick
- No sighting of piping plovers to date. All Reports being submitted daily with QC report.
- Bird monitor will check both work sites to spec requirements.
- Dredge Drag heads are being inspected after every load. No MEC or Endangered wildlife reported to date.

## <u>OHI (MEC)</u>

- OHI (MEC) Techs are onsite, working 3-8hr our shifts, conducting 24-hour coverage on both sites.
- Second team of Techs are onsite in Dewey until operations resume in Fenwick.
- Day box has 8 items in Rehoboth.
  - USACE OESS and OHI coordinated and witnessed the pick-up of all MEC from the day box on 5/24. Currently day box is empty.

## Sand Fence, Dune Grass Planting, Demob

- Began operations in Dewey removing post and rail fencing along the toe of dune.
- Preparatory Phase:
  - Prep Meeting: TBD

## Site Safety

- Inspections for the month of May are at 100%
- Security at both locations 24hrs.
  - WMI will check all staging areas over the holiday to ensure security fence is intact.
- STDL is up to date. There are 1 deficiency.
  - Mirror ordered & arrived. Installing today

## Discuss other business, as appropriate:

• Parking Bethany



USACE Contract: Contract No. W912BU23C0002

**WMI Contract #:** 13220115

Date/Time & Loc: 24 May 2023 @ 1000 hrs., Rehoboth Municipal Complex, 2<sup>nd</sup> floor Caucus Room 229 Rehoboth Ave. Rehoboth Beach, DE 19971

Join Microsoft Teams Meeting: Meeting ID: 243 690 532 190 Passcode: 3uiSyB

<u>Principle Attendees:</u> USACE, WMI, Rehoboth/Dewey/Bethany/South Bethany/Fenwick Officials, DNREC, ER&M, Walters, Tide, Seismic, OHI

Sign-in Sheet: Has everyone present signed in? Who is on the call? (Record Names)

#### Updated Dredge Schedule:

- RN Weeks went off site 5/20. Will not return.
- BEL & Mag on site and discharging to Dewey Beach WX pending.
- RB anticipating arriving May 31<sup>st</sup> (WX pending)

6/10/2023

6/2/2023

5/15/2023

Bethany


Outfalls

South Bethany

6/17/2023

6/5/2023

#### (USACE will be notified on any schedule changes)



6/27/2023

6/18/2023

5/30/2023

7/16/2023

6/24/2023

6/1/2023

17

16

## <u>Holiday Shut down</u>

- Friday 26<sup>th</sup>
  - Stop dredging at 00:00 (possible earlier due to WX)
  - o Break down and consolidate equipment from 00:00 to 08:00
- Monday 29<sup>th</sup>
  - $\circ$   $\;$  Rebuild the line and prep equipment 18:00  $\;$
  - Resume dredging operations 18:00 and discharge in the late evening hours.
- <u>Rehoboth</u>
  - Staging area consolidated along the fence line
    - Leaving a lane for cars to loop around the lot.
    - We would like to open as much of the lot as possible
    - WMI staging on the beach will be b/w 158+00-160+50 (no access closures)
    - Walters Equipment staged on the beach just north of the ADA crossover.
      - With orange fencing and no access closures
- <u>Fenwick</u>
  - Equipment consolidated and secure with orange fence on either side of the Bayard St.
    - All access will be open
- <u>Surveys</u>
  - o Pre-shutdown surveys conducted on Fri morning
  - Post-shutdown surveys will be conducted on Monday morning
  - o Surveys of crossovers

## Action Items since previous progress meeting:

- Dewey Beach Template. Submitted and approved
- RFP 0004 is in review by USACE.

## **Mobilization**

- Mob of Fenwick Island completed
  - State made WMI aware no more equipment can be moved through this access
  - Damage to asphalt directly in front on vehicular beach access at north end of parking lot. Weeks will work with the state to coordinate payment for repairs
  - Fenwick Access (Southern project limits) will be used for Port-o-lets and fuel.
    - Could we have the matts at this access removed to prevent damage?
    - Would it be possible to cone off 4-5 spaces to ensure trucks can get to fuel cubes and bathrooms?
  - o Any additional equipment will be mobilization through S. Bethany access
    - WMI will make all parties aware when these activities are taking place.

## <u>Survey</u>

| Rehoboth Beach BD Quantities              |               |         |
|-------------------------------------------|---------------|---------|
|                                           |               | Pay CYS |
| Before Dredge Quantity                    |               | 269,132 |
| 40+00 to 42+00 Post-Storm Refill Quantity |               | 7,415   |
| Repump 47+00 - 43+00                      |               | 10,572  |
|                                           | Totals        | 287,119 |
|                                           | Pad Accretion | 9,739   |
| Before Dredge Quantity minus accretion    |               | 277,380 |

| Rehoboth Beach Total Quantities            |               |         |
|--------------------------------------------|---------------|---------|
|                                            |               | Pay QTY |
| Rehoboth Beach - North End (47+00 - 26+00) |               | 196,432 |
| Rehoboth Beach - South End (47+00 - 65+00) |               | 71,059  |
| Pre-Storm to Post-Storm Ads 42+00 - 40+00  |               | 7,415   |
| Repump 47+00 - 43+00                       |               | 10,572  |
|                                            | Totals        | 285,477 |
|                                            | Pad Accretion | 9,739   |
| Before Dredge Quantity minus accretion     |               | 275,738 |

- Dewey surveys
  - o BD's to date: Sta. 134+00 to 169+23
  - $\circ~$  AD's to date: Sta. 152+00 161+00 & 166+00 169+23
    - Conducting ADs today for 162+00 165+00
    - Pad 147+00 -151+00
  - Current BD volume 184,963 yd<sup>3</sup>
  - Current AD Volume to Date: 97,731 yd<sup>3</sup>
- Fenwick BD Surveys
  - Sta. 00+00 to 55+00
    - BDs will be updated as needed
  - Current BD volume: 210,926 yd<sup>3</sup>

## **Beachfill & Dredging**

- Rehoboth Beach:
  - Subline Landing: 47+50
    - $\circ$   $\;$  Anticipated removal for June 1st weather pending
    - This line will be put in place in S. Bethany. WMI will make everyone aware of operations being conducted.
    - Total Loads Delivered: 191
- > Dewey Beach:
  - Subline is laid at Sta 150+75. Currently discharging
  - Discharge Location: Top: 163+90 & Bottom: 163+00
  - Beach Access Closures: Van Dyke & Carson
  - BE Loads to Date (as of 7am): 22
  - RN Loads to Date (as of 7am): 2
  - MAG Loads to Date (as of 7am): 26
  - Total Loads Delivered to Date: 50

## Fenwick Island beach:

- Subline is laid at Sta. 27+50.
- Line was repaired and tested. Ready for operations after the Holiday.

## **Crossovers**

- RFI-0004 was submitted regarding number of compaction test. In review by USACE
- Preparatory Phase:
  - Prep Meeting: TBD (prior to start-up)
  - ERM standing by to order materials until after the holiday.
  - Anticipating beginning work 2<sup>nd</sup> week in June.

## <u>Outfalls</u>

- WMI and Walters continue to ensure all outfalls/groins are protected with minimum of 5.0' of coverage.
- WMI and Walters continue to maintain the outfalls ends and ensure they are flowing.
- Initial meeting conducted yesterday (5/24)
- Walters completed VA. St outfall 5/19
  - o Survey onsite today
- Walters is currently conducting operations at the MD street outfall
  - Will complete after the holiday

## **Structure Monitoring**

• Monitors are in place and collecting data in Fenwick, Dewey, and Rehoboth beaches.

## Environmental Concerns

- Bird monitoring surveys being conducted daily in Dewey and Fenwick
- No sighting of piping plovers to date. All Reports being submitted daily with QC report.
- Bird monitor will check both work sites to spec requirements.
- Dredge Drag heads are being inspected after every load. No MEC or Endangered wildlife reported to date.

## <u>OHI (MEC)</u>

- OHI (MEC) Techs are onsite, working 3-8hr our shifts, conducting 24-hour coverage on both sites.
- Second team of Techs are onsite in Dewey until operations resume in Fenwick.
- Day box has 8 items in Rehoboth.
  - USACE OESS and OHI coordinated and witnessed the pick-up of all MEC from the day box on 5/24. Currently day box is empty.

## Sand Fence, Dune Grass Planting, Demob

- Began operations in Dewey removing post and rail fencing along the toe of dune.
- Preparatory Phase:
  - Prep Meeting: TBD

## Site Safety

- Inspections for the month of May are at 100%
- Security at both locations 24hrs.
  - WMI will check all staging areas over the holiday to ensure security fence is intact.
- STDL is up to date. There are 1 deficiency.
  - Mirror ordered & arrived. Installing today

## Discuss other business, as appropriate:

• Parking Bethany



USACE Contract: Contract No. W912BU23C0002

**WMI Contract #:** 13220115

Date/Time & Loc: 24 May 2023 @ 1000 hrs., Rehoboth Municipal Complex, 2<sup>nd</sup> floor Caucus Room 229 Rehoboth Ave. Rehoboth Beach, DE 19971

Join Microsoft Teams Meeting: Meeting ID: 243 690 532 190 Passcode: 3uiSyB

<u>Principle Attendees:</u> USACE, WMI, Rehoboth/Dewey/Bethany/South Bethany/Fenwick Officials, DNREC, ER&M, Walters, Tide, Seismic, OHI

Sign-in Sheet: Has everyone present signed in? Who is on the call? (Record Names)

#### Updated Dredge Schedule:

- RN Weeks went off site 5/20. Will not return.
- BEL & Mag on site and discharging to Dewey Beach WX pending.
- RB anticipating arriving May 31<sup>st</sup> (WX pending)

6/10/2023

6/2/2023

5/15/2023

Bethany


Outfalls

South Bethany

6/17/2023

6/5/2023

#### (USACE will be notified on any schedule changes)



6/27/2023

6/18/2023

5/30/2023

7/16/2023

6/24/2023

6/1/2023

17

16

- Friday 26<sup>th</sup>
  - Stop dredging at 00:00 (possible earlier due to WX)
  - Break down and consolidate equipment from 00:00 to 08:00
- Monday 29<sup>th</sup>
  - $\circ$   $\;$  Rebuild the line and prep equipment 18:00  $\;$
  - Resume dredging operations 18:00 and discharge in the late evening hours.
- <u>Rehoboth</u>
  - Staging area consolidated along the fence line
    - Leaving a lane for cars to loop around the lot.
    - We would like to open as much of the lot as possible
    - WMI staging on the beach will be b/w 158+00-160+50 (no access closures)
    - Walters Equipment staged on the beach just north of the ADA crossover.
      - With orange fencing and no access closures
- <u>Fenwick</u>
  - Equipment consolidated and secure with orange fence on either side of the Bayard St.
    - All access will be open
- <u>Surveys</u>
  - o Pre-shutdown surveys conducted on Fri morning
  - Post-shutdown surveys will be conducted on Monday morning
  - o Surveys of crossovers

#### Action Items since previous progress meeting:

- Dewey Beach Template. Submitted and approved
- RFP 0004 is in review by USACE.

- Mob of Fenwick Island completed
  - State made WMI aware no more equipment can be moved through this access
  - Damage to asphalt directly in front on vehicular beach access at north end of parking lot. Weeks will work with the state to coordinate payment for repairs
  - Fenwick Access (Southern project limits) will be used for Port-o-lets and fuel.
    - Could we have the matts at this access removed to prevent damage?
    - Would it be possible to cone off 4-5 spaces to ensure trucks can get to fuel cubes and bathrooms?
  - o Any additional equipment will be mobilization through S. Bethany access
    - WMI will make all parties aware when these activities are taking place.

| Rehoboth Beach BD Quantities              |               |         |
|-------------------------------------------|---------------|---------|
|                                           |               | Pay CYS |
| Before Dredge Quantity                    |               | 269,132 |
| 40+00 to 42+00 Post-Storm Refill Quantity |               | 7,415   |
| Repump 47+00 - 43+00                      |               | 10,572  |
|                                           | Totals        | 287,119 |
|                                           | Pad Accretion | 9,739   |
| Before Dredge Quantity minus accretion    |               | 277,380 |

| Rehoboth Beach Total Quantities            |               |         |
|--------------------------------------------|---------------|---------|
|                                            |               | Pay QTY |
| Rehoboth Beach - North End (47+00 - 26+00) |               | 196,432 |
| Rehoboth Beach - South End (47+00 - 65+00) |               | 71,059  |
| Pre-Storm to Post-Storm Ads 42+00 - 40+00  |               | 7,415   |
| Repump 47+00 - 43+00                       |               | 10,572  |
|                                            | Totals        | 285,477 |
|                                            | Pad Accretion | 9,739   |
| Before Dredge Quantity minus accretion     |               | 275,738 |

- Dewey surveys
  - o BD's to date: Sta. 134+00 to 169+23
  - $\circ~$  AD's to date: Sta. 152+00 161+00 & 166+00 169+23
    - Conducting ADs today for 162+00 165+00
    - Pad 147+00 -151+00
  - Current BD volume 184,963 yd<sup>3</sup>
  - Current AD Volume to Date: 97,731 yd<sup>3</sup>
- Fenwick BD Surveys
  - Sta. 00+00 to 55+00
    - BDs will be updated as needed
  - Current BD volume: 210,926 yd<sup>3</sup>

- Rehoboth Beach:
  - Subline Landing: 47+50
    - $\circ$   $\;$  Anticipated removal for June 1st weather pending
    - This line will be put in place in S. Bethany. WMI will make everyone aware of operations being conducted.
    - Total Loads Delivered: 191
- > Dewey Beach:
  - Subline is laid at Sta 150+75. Currently discharging
  - Discharge Location: Top: 163+90 & Bottom: 163+00
  - Beach Access Closures: Van Dyke & Carson
  - BE Loads to Date (as of 7am): 22
  - RN Loads to Date (as of 7am): 2
  - MAG Loads to Date (as of 7am): 26
  - Total Loads Delivered to Date: 50

- Subline is laid at Sta. 27+50.
- Line was repaired and tested. Ready for operations after the Holiday.

#### **Crossovers**

- RFI-0004 was submitted regarding number of compaction test. In review by USACE
- Preparatory Phase:
  - Prep Meeting: TBD (prior to start-up)
  - ERM standing by to order materials until after the holiday.
  - Anticipating beginning work 2<sup>nd</sup> week in June.

### <u>Outfalls</u>

- WMI and Walters continue to ensure all outfalls/groins are protected with minimum of 5.0' of coverage.
- WMI and Walters continue to maintain the outfalls ends and ensure they are flowing.
- Initial meeting conducted yesterday (5/24)
- Walters completed VA. St outfall 5/19
  - o Survey onsite today
- Walters is currently conducting operations at the MD street outfall
  - Will complete after the holiday

#### **Structure Monitoring**

• Monitors are in place and collecting data in Fenwick, Dewey, and Rehoboth beaches.

## Environmental Concerns

- Bird monitoring surveys being conducted daily in Dewey and Fenwick
- No sighting of piping plovers to date. All Reports being submitted daily with QC report.
- Bird monitor will check both work sites to spec requirements.
- Dredge Drag heads are being inspected after every load. No MEC or Endangered wildlife reported to date.

#### <u>OHI (MEC)</u>

- OHI (MEC) Techs are onsite, working 3-8hr our shifts, conducting 24-hour coverage on both sites.
- Second team of Techs are onsite in Dewey until operations resume in Fenwick.
- Day box has 8 items in Rehoboth.
  - USACE OESS and OHI coordinated and witnessed the pick-up of all MEC from the day box on 5/24. Currently day box is empty.

- Began operations in Dewey removing post and rail fencing along the toe of dune.
- Preparatory Phase:
  - Prep Meeting: TBD

- Inspections for the month of May are at 100%
- Security at both locations 24hrs.
  - WMI will check all staging areas over the holiday to ensure security fence is intact.
- STDL is up to date. There are 1 deficiency.
  - Mirror ordered & arrived. Installing today

## Discuss other business, as appropriate:



# FY23 DE Coast Nourishment Rehoboth – Dewey – Bethany – S. Bethany & Fenwick Is. WEEKLY PROGRESS MEETING #12 Agenda

USACE Contract: Contract No. W912BU23C0002

**WMI Contract #:** 13220115

Date/Time & Loc: 24 May 2023 @ 1000 hrs., Rehoboth Municipal Complex, 2<sup>nd</sup> floor Caucus Room 229 Rehoboth Ave. Rehoboth Beach, DE 19971

Join Microsoft Teams Meeting: Meeting ID: 243 690 532 190 Passcode: 3uiSyB

<u>Principle Attendees:</u> USACE, WMI, Rehoboth/Dewey/Bethany/South Bethany/Fenwick Officials, DNREC, ER&M, Walters, Tide, Seismic, OHI

Sign-in Sheet: Has everyone present signed in? Who is on the call? (Record Names)

#### Updated Dredge Schedule:

- RN Weeks went off site 5/20. Will not return.
- BEL & Mag on site and discharging to Dewey Beach WX pending.
- RB anticipating arriving May 31<sup>st</sup> (WX pending)

6/10/2023

6/2/2023

5/15/2023

Bethany


Outfalls

South Bethany

6/17/2023

6/5/2023

#### (USACE will be notified on any schedule changes)



6/27/2023

6/18/2023

5/30/2023

7/16/2023

6/24/2023

6/1/2023

17

16

15

- Friday 26<sup>th</sup>
  - Stop dredging at 00:00 (possible earlier due to WX)
  - Break down and consolidate equipment from 00:00 to 08:00
- Monday 29<sup>th</sup>
  - $\circ$   $\;$  Rebuild the line and prep equipment 18:00  $\;$
  - Resume dredging operations 18:00 and discharge in the late evening hours.
- <u>Rehoboth</u>
  - Staging area consolidated along the fence line
    - Leaving a lane for cars to loop around the lot.
    - We would like to open as much of the lot as possible
    - WMI staging on the beach will be b/w 158+00-160+50 (no access closures)
    - Walters Equipment staged on the beach just north of the ADA crossover.
      - With orange fencing and no access closures
- <u>Fenwick</u>
  - Equipment consolidated and secure with orange fence on either side of the Bayard St.
    - All access will be open
- <u>Surveys</u>
  - o Pre-shutdown surveys conducted on Fri morning
  - Post-shutdown surveys will be conducted on Monday morning
  - o Surveys of crossovers

#### Action Items since previous progress meeting:

- Dewey Beach Template. Submitted and approved
- RFP 0004 is in review by USACE.

- Mob of Fenwick Island completed
  - State made WMI aware no more equipment can be moved through this access
  - Damage to asphalt directly in front on vehicular beach access at north end of parking lot. Weeks will work with the state to coordinate payment for repairs
  - Fenwick Access (Southern project limits) will be used for Port-o-lets and fuel.
    - Could we have the matts at this access removed to prevent damage?
    - Would it be possible to cone off 4-5 spaces to ensure trucks can get to fuel cubes and bathrooms?
  - o Any additional equipment will be mobilization through S. Bethany access
    - WMI will make all parties aware when these activities are taking place.

| Rehoboth Beach BD Quantities              |               |         |
|-------------------------------------------|---------------|---------|
|                                           |               | Pay CYS |
| Before Dredge Quantity                    |               | 269,132 |
| 40+00 to 42+00 Post-Storm Refill Quantity |               | 7,415   |
| Repump 47+00 - 43+00                      |               | 10,572  |
|                                           | Totals        | 287,119 |
|                                           | Pad Accretion | 9,739   |
| Before Dredge Quantity minus accretion    |               | 277,380 |

| Rehoboth Beach Total Quantities            |               |         |
|--------------------------------------------|---------------|---------|
|                                            |               | Pay QTY |
| Rehoboth Beach - North End (47+00 - 26+00) |               | 196,432 |
| Rehoboth Beach - South End (47+00 - 65+00) |               | 71,059  |
| Pre-Storm to Post-Storm Ads 42+00 - 40+00  |               | 7,415   |
| Repump 47+00 - 43+00                       |               | 10,572  |
|                                            | Totals        | 285,477 |
|                                            | Pad Accretion | 9,739   |
| Before Dredge Quantity minus accretion     |               | 275,738 |

- Dewey surveys
  - o BD's to date: Sta. 134+00 to 169+23
  - $\circ~$  AD's to date: Sta. 152+00 161+00 & 166+00 169+23
    - Conducting ADs today for 162+00 165+00
    - Pad 147+00 -151+00
  - Current BD volume 184,963 yd<sup>3</sup>
  - Current AD Volume to Date: 97,731 yd<sup>3</sup>
- Fenwick BD Surveys
  - Sta. 00+00 to 55+00
    - BDs will be updated as needed
  - Current BD volume: 210,926 yd<sup>3</sup>

- Rehoboth Beach:
  - Subline Landing: 47+50
    - $\circ$   $\;$  Anticipated removal for June 1st weather pending
    - This line will be put in place in S. Bethany. WMI will make everyone aware of operations being conducted.
    - Total Loads Delivered: 191
- > Dewey Beach:
  - Subline is laid at Sta 150+75. Currently discharging
  - Discharge Location: Top: 163+90 & Bottom: 163+00
  - Beach Access Closures: Van Dyke & Carson
  - BE Loads to Date (as of 7am): 22
  - RN Loads to Date (as of 7am): 2
  - MAG Loads to Date (as of 7am): 26
  - Total Loads Delivered to Date: 50

- Subline is laid at Sta. 27+50.
- Line was repaired and tested. Ready for operations after the Holiday.

#### **Crossovers**

- RFI-0004 was submitted regarding number of compaction test. In review by USACE
- Preparatory Phase:
  - Prep Meeting: TBD (prior to start-up)
  - ERM standing by to order materials until after the holiday.
  - Anticipating beginning work 2<sup>nd</sup> week in June.

### <u>Outfalls</u>

- WMI and Walters continue to ensure all outfalls/groins are protected with minimum of 5.0' of coverage.
- WMI and Walters continue to maintain the outfalls ends and ensure they are flowing.
- Initial meeting conducted yesterday (5/24)
- Walters completed VA. St outfall 5/19
  - o Survey onsite today
- Walters is currently conducting operations at the MD street outfall
  - Will complete after the holiday

#### **Structure Monitoring**

• Monitors are in place and collecting data in Fenwick, Dewey, and Rehoboth beaches.

## Environmental Concerns

- Bird monitoring surveys being conducted daily in Dewey and Fenwick
- No sighting of piping plovers to date. All Reports being submitted daily with QC report.
- Bird monitor will check both work sites to spec requirements.
- Dredge Drag heads are being inspected after every load. No MEC or Endangered wildlife reported to date.

#### <u>OHI (MEC)</u>

- OHI (MEC) Techs are onsite, working 3-8hr our shifts, conducting 24-hour coverage on both sites.
- Second team of Techs are onsite in Dewey until operations resume in Fenwick.
- Day box has 8 items in Rehoboth.
  - USACE OESS and OHI coordinated and witnessed the pick-up of all MEC from the day box on 5/24. Currently day box is empty.

- Began operations in Dewey removing post and rail fencing along the toe of dune.
- Preparatory Phase:
  - Prep Meeting: TBD

- Inspections for the month of May are at 100%
- Security at both locations 24hrs.
  - WMI will check all staging areas over the holiday to ensure security fence is intact.
- STDL is up to date. There are 1 deficiency.
  - Mirror ordered & arrived. Installing today

## Discuss other business, as appropriate:



# FY23 DE Coast Nourishment Rehoboth – Dewey – Bethany – S. Bethany & Fenwick Is. WEEKLY PROGRESS MEETING #12 Agenda

USACE Contract: Contract No. W912BU23C0002

**WMI Contract #:** 13220115

Date/Time & Loc: 24 May 2023 @ 1000 hrs., Rehoboth Municipal Complex, 2<sup>nd</sup> floor Caucus Room 229 Rehoboth Ave. Rehoboth Beach, DE 19971

Join Microsoft Teams Meeting: Meeting ID: 243 690 532 190 Passcode: 3uiSyB

<u>Principle Attendees:</u> USACE, WMI, Rehoboth/Dewey/Bethany/South Bethany/Fenwick Officials, DNREC, ER&M, Walters, Tide, Seismic, OHI

Sign-in Sheet: Has everyone present signed in? Who is on the call? (Record Names)

#### Updated Dredge Schedule:

- RN Weeks went off site 5/20. Will not return.
- BEL & Mag on site and discharging to Dewey Beach WX pending.
- RB anticipating arriving May 31<sup>st</sup> (WX pending)

6/10/2023

6/2/2023

5/15/2023

Bethany


Outfalls

South Bethany

6/17/2023

6/5/2023

#### (USACE will be notified on any schedule changes)



6/27/2023

6/18/2023

5/30/2023

7/16/2023

6/24/2023

6/1/2023

17

16

15

- Friday 26<sup>th</sup>
  - Stop dredging at 00:00 (possible earlier due to WX)
  - Break down and consolidate equipment from 00:00 to 08:00
- Monday 29<sup>th</sup>
  - $\circ$   $\;$  Rebuild the line and prep equipment 18:00  $\;$
  - Resume dredging operations 18:00 and discharge in the late evening hours.
- <u>Rehoboth</u>
  - Staging area consolidated along the fence line
    - Leaving a lane for cars to loop around the lot.
    - We would like to open as much of the lot as possible
    - WMI staging on the beach will be b/w 158+00-160+50 (no access closures)
    - Walters Equipment staged on the beach just north of the ADA crossover.
      - With orange fencing and no access closures
- <u>Fenwick</u>
  - Equipment consolidated and secure with orange fence on either side of the Bayard St.
    - All access will be open
- <u>Surveys</u>
  - o Pre-shutdown surveys conducted on Fri morning
  - Post-shutdown surveys will be conducted on Monday morning
  - o Surveys of crossovers

#### Action Items since previous progress meeting:

- Dewey Beach Template. Submitted and approved
- RFP 0004 is in review by USACE.

- Mob of Fenwick Island completed
  - State made WMI aware no more equipment can be moved through this access
  - Damage to asphalt directly in front on vehicular beach access at north end of parking lot. Weeks will work with the state to coordinate payment for repairs
  - Fenwick Access (Southern project limits) will be used for Port-o-lets and fuel.
    - Could we have the matts at this access removed to prevent damage?
    - Would it be possible to cone off 4-5 spaces to ensure trucks can get to fuel cubes and bathrooms?
  - o Any additional equipment will be mobilization through S. Bethany access
    - WMI will make all parties aware when these activities are taking place.

| Rehoboth Beach BD Quantities              |               |         |
|-------------------------------------------|---------------|---------|
|                                           |               | Pay CYS |
| Before Dredge Quantity                    |               | 269,132 |
| 40+00 to 42+00 Post-Storm Refill Quantity |               | 7,415   |
| Repump 47+00 - 43+00                      |               | 10,572  |
|                                           | Totals        | 287,119 |
|                                           | Pad Accretion | 9,739   |
| Before Dredge Quantity minus accretion    |               | 277,380 |

| Rehoboth Beach Total Quantities            |               |         |
|--------------------------------------------|---------------|---------|
|                                            |               | Pay QTY |
| Rehoboth Beach - North End (47+00 - 26+00) |               | 196,432 |
| Rehoboth Beach - South End (47+00 - 65+00) |               | 71,059  |
| Pre-Storm to Post-Storm Ads 42+00 - 40+00  |               | 7,415   |
| Repump 47+00 - 43+00                       |               | 10,572  |
|                                            | Totals        | 285,477 |
|                                            | Pad Accretion | 9,739   |
| Before Dredge Quantity minus accretion     |               | 275,738 |

- Dewey surveys
  - o BD's to date: Sta. 134+00 to 169+23
  - $\circ~$  AD's to date: Sta. 152+00 161+00 & 166+00 169+23
    - Conducting ADs today for 162+00 165+00
    - Pad 147+00 -151+00
  - Current BD volume 184,963 yd<sup>3</sup>
  - Current AD Volume to Date: 97,731 yd<sup>3</sup>
- Fenwick BD Surveys
  - Sta. 00+00 to 55+00
    - BDs will be updated as needed
  - Current BD volume: 210,926 yd<sup>3</sup>

- Rehoboth Beach:
  - Subline Landing: 47+50
    - $\circ$   $\;$  Anticipated removal for June 1st weather pending
    - This line will be put in place in S. Bethany. WMI will make everyone aware of operations being conducted.
    - Total Loads Delivered: 191
- > Dewey Beach:
  - Subline is laid at Sta 150+75. Currently discharging
  - Discharge Location: Top: 163+90 & Bottom: 163+00
  - Beach Access Closures: Van Dyke & Carson
  - BE Loads to Date (as of 7am): 22
  - RN Loads to Date (as of 7am): 2
  - MAG Loads to Date (as of 7am): 26
  - Total Loads Delivered to Date: 50

- Subline is laid at Sta. 27+50.
- Line was repaired and tested. Ready for operations after the Holiday.

#### **Crossovers**

- RFI-0004 was submitted regarding number of compaction test. In review by USACE
- Preparatory Phase:
  - Prep Meeting: TBD (prior to start-up)
  - ERM standing by to order materials until after the holiday.
  - Anticipating beginning work 2<sup>nd</sup> week in June.

### <u>Outfalls</u>

- WMI and Walters continue to ensure all outfalls/groins are protected with minimum of 5.0' of coverage.
- WMI and Walters continue to maintain the outfalls ends and ensure they are flowing.
- Initial meeting conducted yesterday (5/24)
- Walters completed VA. St outfall 5/19
  - o Survey onsite today
- Walters is currently conducting operations at the MD street outfall
  - Will complete after the holiday

#### **Structure Monitoring**

• Monitors are in place and collecting data in Fenwick, Dewey, and Rehoboth beaches.

## Environmental Concerns

- Bird monitoring surveys being conducted daily in Dewey and Fenwick
- No sighting of piping plovers to date. All Reports being submitted daily with QC report.
- Bird monitor will check both work sites to spec requirements.
- Dredge Drag heads are being inspected after every load. No MEC or Endangered wildlife reported to date.

#### <u>OHI (MEC)</u>

- OHI (MEC) Techs are onsite, working 3-8hr our shifts, conducting 24-hour coverage on both sites.
- Second team of Techs are onsite in Dewey until operations resume in Fenwick.
- Day box has 8 items in Rehoboth.
  - USACE OESS and OHI coordinated and witnessed the pick-up of all MEC from the day box on 5/24. Currently day box is empty.

- Began operations in Dewey removing post and rail fencing along the toe of dune.
- Preparatory Phase:
  - Prep Meeting: TBD

- Inspections for the month of May are at 100%
- Security at both locations 24hrs.
  - WMI will check all staging areas over the holiday to ensure security fence is intact.
- STDL is up to date. There are 1 deficiency.
  - Mirror ordered & arrived. Installing today

## Discuss other business, as appropriate:



# FY23 DE Coast Nourishment Rehoboth – Dewey – Bethany – S. Bethany & Fenwick Is. WEEKLY PROGRESS MEETING #12 Agenda

USACE Contract: Contract No. W912BU23C0002

**WMI Contract #:** 13220115

Date/Time & Loc: 24 May 2023 @ 1000 hrs., Rehoboth Municipal Complex, 2<sup>nd</sup> floor Caucus Room 229 Rehoboth Ave. Rehoboth Beach, DE 19971

Join Microsoft Teams Meeting: Meeting ID: 243 690 532 190 Passcode: 3uiSyB

<u>Principle Attendees:</u> USACE, WMI, Rehoboth/Dewey/Bethany/South Bethany/Fenwick Officials, DNREC, ER&M, Walters, Tide, Seismic, OHI

Sign-in Sheet: Has everyone present signed in? Who is on the call? (Record Names)

#### Updated Dredge Schedule:

- RN Weeks went off site 5/20. Will not return.
- BEL & Mag on site and discharging to Dewey Beach WX pending.
- RB anticipating arriving May 31<sup>st</sup> (WX pending)

6/10/2023

6/2/2023

5/15/2023

Bethany


Outfalls

South Bethany

6/17/2023

6/5/2023

#### (USACE will be notified on any schedule changes)



6/27/2023

6/18/2023

5/30/2023

7/16/2023

6/24/2023

6/1/2023

17

16

15

- Friday 26<sup>th</sup>
  - Stop dredging at 00:00 (possible earlier due to WX)
  - Break down and consolidate equipment from 00:00 to 08:00
- Monday 29<sup>th</sup>
  - $\circ$   $\;$  Rebuild the line and prep equipment 18:00  $\;$
  - Resume dredging operations 18:00 and discharge in the late evening hours.
- <u>Rehoboth</u>
  - Staging area consolidated along the fence line
    - Leaving a lane for cars to loop around the lot.
    - We would like to open as much of the lot as possible
    - WMI staging on the beach will be b/w 158+00-160+50 (no access closures)
    - Walters Equipment staged on the beach just north of the ADA crossover.
      - With orange fencing and no access closures
- <u>Fenwick</u>
  - Equipment consolidated and secure with orange fence on either side of the Bayard St.
    - All access will be open
- <u>Surveys</u>
  - o Pre-shutdown surveys conducted on Fri morning
  - Post-shutdown surveys will be conducted on Monday morning
  - o Surveys of crossovers

#### Action Items since previous progress meeting:

- Dewey Beach Template. Submitted and approved
- RFP 0004 is in review by USACE.

- Mob of Fenwick Island completed
  - State made WMI aware no more equipment can be moved through this access
  - Damage to asphalt directly in front on vehicular beach access at north end of parking lot. Weeks will work with the state to coordinate payment for repairs
  - Fenwick Access (Southern project limits) will be used for Port-o-lets and fuel.
    - Could we have the matts at this access removed to prevent damage?
    - Would it be possible to cone off 4-5 spaces to ensure trucks can get to fuel cubes and bathrooms?
  - o Any additional equipment will be mobilization through S. Bethany access
    - WMI will make all parties aware when these activities are taking place.

| Rehoboth Beach BD Quantities              |               |         |
|-------------------------------------------|---------------|---------|
|                                           |               | Pay CYS |
| Before Dredge Quantity                    |               | 269,132 |
| 40+00 to 42+00 Post-Storm Refill Quantity |               | 7,415   |
| Repump 47+00 - 43+00                      |               | 10,572  |
|                                           | Totals        | 287,119 |
|                                           | Pad Accretion | 9,739   |
| Before Dredge Quantity minus accretion    |               | 277,380 |

| Rehoboth Beach Total Quantities            |               |         |
|--------------------------------------------|---------------|---------|
|                                            |               | Pay QTY |
| Rehoboth Beach - North End (47+00 - 26+00) |               | 196,432 |
| Rehoboth Beach - South End (47+00 - 65+00) |               | 71,059  |
| Pre-Storm to Post-Storm Ads 42+00 - 40+00  |               | 7,415   |
| Repump 47+00 - 43+00                       |               | 10,572  |
|                                            | Totals        | 285,477 |
|                                            | Pad Accretion | 9,739   |
| Before Dredge Quantity minus accretion     |               | 275,738 |

- Dewey surveys
  - o BD's to date: Sta. 134+00 to 169+23
  - $\circ~$  AD's to date: Sta. 152+00 161+00 & 166+00 169+23
    - Conducting ADs today for 162+00 165+00
    - Pad 147+00 -151+00
  - Current BD volume 184,963 yd<sup>3</sup>
  - Current AD Volume to Date: 97,731 yd<sup>3</sup>
- Fenwick BD Surveys
  - Sta. 00+00 to 55+00
    - BDs will be updated as needed
  - Current BD volume: 210,926 yd<sup>3</sup>

- Rehoboth Beach:
  - Subline Landing: 47+50
    - $\circ$   $\;$  Anticipated removal for June 1st weather pending
    - This line will be put in place in S. Bethany. WMI will make everyone aware of operations being conducted.
    - o Total Loads Delivered: 191
- > Dewey Beach:
  - Subline is laid at Sta 150+75. Currently discharging
  - Discharge Location: Top: 163+90 & Bottom: 163+00
  - Beach Access Closures: Van Dyke & Carson
  - BE Loads to Date (as of 7am): 22
  - RN Loads to Date (as of 7am): 2
  - MAG Loads to Date (as of 7am): 26
  - Total Loads Delivered to Date: 50

- Subline is laid at Sta. 27+50.
- Line was repaired and tested. Ready for operations after the Holiday.

#### **Crossovers**

- RFI-0004 was submitted regarding number of compaction test. In review by USACE
- Preparatory Phase:
  - Prep Meeting: TBD (prior to start-up)
  - ERM standing by to order materials until after the holiday.
  - Anticipating beginning work 2<sup>nd</sup> week in June.

### <u>Outfalls</u>

- WMI and Walters continue to ensure all outfalls/groins are protected with minimum of 5.0' of coverage.
- WMI and Walters continue to maintain the outfalls ends and ensure they are flowing.
- Initial meeting conducted yesterday (5/24)
- Walters completed VA. St outfall 5/19
  - o Survey onsite today
- Walters is currently conducting operations at the MD street outfall
  - Will complete after the holiday

#### **Structure Monitoring**

• Monitors are in place and collecting data in Fenwick, Dewey, and Rehoboth beaches.

## Environmental Concerns

- Bird monitoring surveys being conducted daily in Dewey and Fenwick
- No sighting of piping plovers to date. All Reports being submitted daily with QC report.
- Bird monitor will check both work sites to spec requirements.
- Dredge Drag heads are being inspected after every load. No MEC or Endangered wildlife reported to date.

#### <u>OHI (MEC)</u>

- OHI (MEC) Techs are onsite, working 3-8hr our shifts, conducting 24-hour coverage on both sites.
- Second team of Techs are onsite in Dewey until operations resume in Fenwick.
- Day box has 8 items in Rehoboth.
  - USACE OESS and OHI coordinated and witnessed the pick-up of all MEC from the day box on 5/24. Currently day box is empty.

- Began operations in Dewey removing post and rail fencing along the toe of dune.
- Preparatory Phase:
  - Prep Meeting: TBD

- Inspections for the month of May are at 100%
- Security at both locations 24hrs.
  - WMI will check all staging areas over the holiday to ensure security fence is intact.
- STDL is up to date. There are 1 deficiency.
  - Mirror ordered & arrived. Installing today

## Discuss other business, as appropriate:



# FY23 DE Coast Nourishment Rehoboth – Dewey – Bethany – S. Bethany & Fenwick Is. WEEKLY PROGRESS MEETING #12 Agenda

USACE Contract: Contract No. W912BU23C0002

**WMI Contract #:** 13220115

Date/Time & Loc: 24 May 2023 @ 1000 hrs., Rehoboth Municipal Complex, 2<sup>nd</sup> floor Caucus Room 229 Rehoboth Ave. Rehoboth Beach, DE 19971

Join Microsoft Teams Meeting: Meeting ID: 243 690 532 190 Passcode: 3uiSyB

<u>Principle Attendees:</u> USACE, WMI, Rehoboth/Dewey/Bethany/South Bethany/Fenwick Officials, DNREC, ER&M, Walters, Tide, Seismic, OHI

Sign-in Sheet: Has everyone present signed in? Who is on the call? (Record Names)

#### Updated Dredge Schedule:

- RN Weeks went off site 5/20. Will not return.
- BEL & Mag on site and discharging to Dewey Beach WX pending.
- RB anticipating arriving May 31<sup>st</sup> (WX pending)

6/10/2023

6/2/2023

5/15/2023

Bethany


Outfalls

South Bethany

6/17/2023

6/5/2023

#### (USACE will be notified on any schedule changes)



6/27/2023

6/18/2023

5/30/2023

7/16/2023

6/24/2023

6/1/2023

17

16

15

- Friday 26<sup>th</sup>
  - Stop dredging at 00:00 (possible earlier due to WX)
  - Break down and consolidate equipment from 00:00 to 08:00
- Monday 29<sup>th</sup>
  - $\circ$   $\;$  Rebuild the line and prep equipment 18:00  $\;$
  - Resume dredging operations 18:00 and discharge in the late evening hours.
- <u>Rehoboth</u>
  - Staging area consolidated along the fence line
    - Leaving a lane for cars to loop around the lot.
    - We would like to open as much of the lot as possible
    - WMI staging on the beach will be b/w 158+00-160+50 (no access closures)
    - Walters Equipment staged on the beach just north of the ADA crossover.
      - With orange fencing and no access closures
- <u>Fenwick</u>
  - Equipment consolidated and secure with orange fence on either side of the Bayard St.
    - All access will be open
- <u>Surveys</u>
  - o Pre-shutdown surveys conducted on Fri morning
  - Post-shutdown surveys will be conducted on Monday morning
  - o Surveys of crossovers

#### Action Items since previous progress meeting:

- Dewey Beach Template. Submitted and approved
- RFP 0004 is in review by USACE.

- Mob of Fenwick Island completed
  - State made WMI aware no more equipment can be moved through this access
  - Damage to asphalt directly in front on vehicular beach access at north end of parking lot. Weeks will work with the state to coordinate payment for repairs
  - Fenwick Access (Southern project limits) will be used for Port-o-lets and fuel.
    - Could we have the matts at this access removed to prevent damage?
    - Would it be possible to cone off 4-5 spaces to ensure trucks can get to fuel cubes and bathrooms?
  - o Any additional equipment will be mobilization through S. Bethany access
    - WMI will make all parties aware when these activities are taking place.

| Rehoboth Beach BD Quantities              |               |         |
|-------------------------------------------|---------------|---------|
|                                           |               | Pay CYS |
| Before Dredge Quantity                    |               | 269,132 |
| 40+00 to 42+00 Post-Storm Refill Quantity |               | 7,415   |
| Repump 47+00 - 43+00                      |               | 10,572  |
|                                           | Totals        | 287,119 |
|                                           | Pad Accretion | 9,739   |
| Before Dredge Quantity minus accretion    |               | 277,380 |

| Rehoboth Beach Total Quantities            |               |         |
|--------------------------------------------|---------------|---------|
|                                            |               | Pay QTY |
| Rehoboth Beach - North End (47+00 - 26+00) |               | 196,432 |
| Rehoboth Beach - South End (47+00 - 65+00) |               | 71,059  |
| Pre-Storm to Post-Storm Ads 42+00 - 40+00  |               | 7,415   |
| Repump 47+00 - 43+00                       |               | 10,572  |
|                                            | Totals        | 285,477 |
|                                            | Pad Accretion | 9,739   |
| Before Dredge Quantity minus accretion     |               | 275,738 |

- Dewey surveys
  - o BD's to date: Sta. 134+00 to 169+23
  - $\circ~$  AD's to date: Sta. 152+00 161+00 & 166+00 169+23
    - Conducting ADs today for 162+00 165+00
    - Pad 147+00 -151+00
  - Current BD volume 184,963 yd<sup>3</sup>
  - Current AD Volume to Date: 97,731 yd<sup>3</sup>
- Fenwick BD Surveys
  - Sta. 00+00 to 55+00
    - BDs will be updated as needed
  - Current BD volume: 210,926 yd<sup>3</sup>

- Rehoboth Beach:
  - Subline Landing: 47+50
    - $\circ$   $\;$  Anticipated removal for June 1st weather pending
    - This line will be put in place in S. Bethany. WMI will make everyone aware of operations being conducted.
    - o Total Loads Delivered: 191
- > Dewey Beach:
  - Subline is laid at Sta 150+75. Currently discharging
  - Discharge Location: Top: 163+90 & Bottom: 163+00
  - Beach Access Closures: Van Dyke & Carson
  - BE Loads to Date (as of 7am): 22
  - RN Loads to Date (as of 7am): 2
  - MAG Loads to Date (as of 7am): 26
  - Total Loads Delivered to Date: 50

- Subline is laid at Sta. 27+50.
- Line was repaired and tested. Ready for operations after the Holiday.

#### **Crossovers**

- RFI-0004 was submitted regarding number of compaction test. In review by USACE
- Preparatory Phase:
  - Prep Meeting: TBD (prior to start-up)
  - ERM standing by to order materials until after the holiday.
  - Anticipating beginning work 2<sup>nd</sup> week in June.

### <u>Outfalls</u>

- WMI and Walters continue to ensure all outfalls/groins are protected with minimum of 5.0' of coverage.
- WMI and Walters continue to maintain the outfalls ends and ensure they are flowing.
- Initial meeting conducted yesterday (5/24)
- Walters completed VA. St outfall 5/19
  - o Survey onsite today
- Walters is currently conducting operations at the MD street outfall
  - Will complete after the holiday

#### **Structure Monitoring**

• Monitors are in place and collecting data in Fenwick, Dewey, and Rehoboth beaches.

## Environmental Concerns

- Bird monitoring surveys being conducted daily in Dewey and Fenwick
- No sighting of piping plovers to date. All Reports being submitted daily with QC report.
- Bird monitor will check both work sites to spec requirements.
- Dredge Drag heads are being inspected after every load. No MEC or Endangered wildlife reported to date.

#### <u>OHI (MEC)</u>

- OHI (MEC) Techs are onsite, working 3-8hr our shifts, conducting 24-hour coverage on both sites.
- Second team of Techs are onsite in Dewey until operations resume in Fenwick.
- Day box has 8 items in Rehoboth.
  - USACE OESS and OHI coordinated and witnessed the pick-up of all MEC from the day box on 5/24. Currently day box is empty.

- Began operations in Dewey removing post and rail fencing along the toe of dune.
- Preparatory Phase:
  - Prep Meeting: TBD

- Inspections for the month of May are at 100%
- Security at both locations 24hrs.
  - WMI will check all staging areas over the holiday to ensure security fence is intact.
- STDL is up to date. There are 1 deficiency.
  - Mirror ordered & arrived. Installing today

## Discuss other business, as appropriate:



# FY23 DE Coast Nourishment Rehoboth – Dewey – Bethany – S. Bethany & Fenwick Is. WEEKLY PROGRESS MEETING #12 Agenda

USACE Contract: Contract No. W912BU23C0002

**WMI Contract #:** 13220115

Date/Time & Loc: 24 May 2023 @ 1000 hrs., Rehoboth Municipal Complex, 2<sup>nd</sup> floor Caucus Room 229 Rehoboth Ave. Rehoboth Beach, DE 19971

Join Microsoft Teams Meeting: Meeting ID: 243 690 532 190 Passcode: 3uiSyB

<u>Principle Attendees:</u> USACE, WMI, Rehoboth/Dewey/Bethany/South Bethany/Fenwick Officials, DNREC, ER&M, Walters, Tide, Seismic, OHI

Sign-in Sheet: Has everyone present signed in? Who is on the call? (Record Names)

#### Updated Dredge Schedule:

- RN Weeks went off site 5/20. Will not return.
- BEL & Mag on site and discharging to Dewey Beach WX pending.
- RB anticipating arriving May 31<sup>st</sup> (WX pending)

6/10/2023

6/2/2023

5/15/2023

Bethany


Outfalls

South Bethany

6/17/2023

6/5/2023

#### (USACE will be notified on any schedule changes)



6/27/2023

6/18/2023

5/30/2023

7/16/2023

6/24/2023

6/1/2023

17

16

15

- Friday 26<sup>th</sup>
  - Stop dredging at 00:00 (possible earlier due to WX)
  - Break down and consolidate equipment from 00:00 to 08:00
- Monday 29<sup>th</sup>
  - $\circ$   $\;$  Rebuild the line and prep equipment 18:00  $\;$
  - Resume dredging operations 18:00 and discharge in the late evening hours.
- <u>Rehoboth</u>
  - Staging area consolidated along the fence line
    - Leaving a lane for cars to loop around the lot.
    - We would like to open as much of the lot as possible
    - WMI staging on the beach will be b/w 158+00-160+50 (no access closures)
    - Walters Equipment staged on the beach just north of the ADA crossover.
      - With orange fencing and no access closures
- <u>Fenwick</u>
  - Equipment consolidated and secure with orange fence on either side of the Bayard St.
    - All access will be open
- <u>Surveys</u>
  - o Pre-shutdown surveys conducted on Fri morning
  - Post-shutdown surveys will be conducted on Monday morning
  - o Surveys of crossovers

#### Action Items since previous progress meeting:

- Dewey Beach Template. Submitted and approved
- RFP 0004 is in review by USACE.

- Mob of Fenwick Island completed
  - State made WMI aware no more equipment can be moved through this access
  - Damage to asphalt directly in front on vehicular beach access at north end of parking lot. Weeks will work with the state to coordinate payment for repairs
  - Fenwick Access (Southern project limits) will be used for Port-o-lets and fuel.
    - Could we have the matts at this access removed to prevent damage?
    - Would it be possible to cone off 4-5 spaces to ensure trucks can get to fuel cubes and bathrooms?
  - o Any additional equipment will be mobilization through S. Bethany access
    - WMI will make all parties aware when these activities are taking place.

| Rehoboth Beach BD Quantities              |               |         |
|-------------------------------------------|---------------|---------|
|                                           |               | Pay CYS |
| Before Dredge Quantity                    |               | 269,132 |
| 40+00 to 42+00 Post-Storm Refill Quantity |               | 7,415   |
| Repump 47+00 - 43+00                      |               | 10,572  |
|                                           | Totals        | 287,119 |
|                                           | Pad Accretion | 9,739   |
| Before Dredge Quantity minus accretion    |               | 277,380 |

| Rehoboth Beach Total Quantities            |               |         |
|--------------------------------------------|---------------|---------|
|                                            |               | Pay QTY |
| Rehoboth Beach - North End (47+00 - 26+00) |               | 196,432 |
| Rehoboth Beach - South End (47+00 - 65+00) |               | 71,059  |
| Pre-Storm to Post-Storm Ads 42+00 - 40+00  |               | 7,415   |
| Repump 47+00 - 43+00                       |               | 10,572  |
|                                            | Totals        | 285,477 |
|                                            | Pad Accretion | 9,739   |
| Before Dredge Quantity minus accretion     |               | 275,738 |

- Dewey surveys
  - o BD's to date: Sta. 134+00 to 169+23
  - $\circ~$  AD's to date: Sta. 152+00 161+00 & 166+00 169+23
    - Conducting ADs today for 162+00 165+00
    - Pad 147+00 -151+00
  - Current BD volume 184,963 yd<sup>3</sup>
  - Current AD Volume to Date: 97,731 yd<sup>3</sup>
- Fenwick BD Surveys
  - Sta. 00+00 to 55+00
    - BDs will be updated as needed
  - Current BD volume: 210,926 yd<sup>3</sup>

- Rehoboth Beach:
  - Subline Landing: 47+50
    - $\circ$   $\;$  Anticipated removal for June 1st weather pending
    - This line will be put in place in S. Bethany. WMI will make everyone aware of operations being conducted.
    - o Total Loads Delivered: 191
- > Dewey Beach:
  - Subline is laid at Sta 150+75. Currently discharging
  - Discharge Location: Top: 163+90 & Bottom: 163+00
  - Beach Access Closures: Van Dyke & Carson
  - BE Loads to Date (as of 7am): 22
  - RN Loads to Date (as of 7am): 2
  - MAG Loads to Date (as of 7am): 26
  - Total Loads Delivered to Date: 50

- Subline is laid at Sta. 27+50.
- Line was repaired and tested. Ready for operations after the Holiday.

#### **Crossovers**

- RFI-0004 was submitted regarding number of compaction test. In review by USACE
- Preparatory Phase:
  - Prep Meeting: TBD (prior to start-up)
  - ERM standing by to order materials until after the holiday.
  - Anticipating beginning work 2<sup>nd</sup> week in June.

### <u>Outfalls</u>

- WMI and Walters continue to ensure all outfalls/groins are protected with minimum of 5.0' of coverage.
- WMI and Walters continue to maintain the outfalls ends and ensure they are flowing.
- Initial meeting conducted yesterday (5/24)
- Walters completed VA. St outfall 5/19
  - o Survey onsite today
- Walters is currently conducting operations at the MD street outfall
  - Will complete after the holiday

#### **Structure Monitoring**

• Monitors are in place and collecting data in Fenwick, Dewey, and Rehoboth beaches.

## Environmental Concerns

- Bird monitoring surveys being conducted daily in Dewey and Fenwick
- No sighting of piping plovers to date. All Reports being submitted daily with QC report.
- Bird monitor will check both work sites to spec requirements.
- Dredge Drag heads are being inspected after every load. No MEC or Endangered wildlife reported to date.

#### <u>OHI (MEC)</u>

- OHI (MEC) Techs are onsite, working 3-8hr our shifts, conducting 24-hour coverage on both sites.
- Second team of Techs are onsite in Dewey until operations resume in Fenwick.
- Day box has 8 items in Rehoboth.
  - USACE OESS and OHI coordinated and witnessed the pick-up of all MEC from the day box on 5/24. Currently day box is empty.

- Began operations in Dewey removing post and rail fencing along the toe of dune.
- Preparatory Phase:
  - Prep Meeting: TBD

- Inspections for the month of May are at 100%
- Security at both locations 24hrs.
  - WMI will check all staging areas over the holiday to ensure security fence is intact.
- STDL is up to date. There are 1 deficiency.
  - Mirror ordered & arrived. Installing today

## Discuss other business, as appropriate:



# FY23 DE Coast Nourishment Rehoboth – Dewey – Bethany – S. Bethany & Fenwick Is. WEEKLY PROGRESS MEETING #12 Agenda

USACE Contract: Contract No. W912BU23C0002

**WMI Contract #:** 13220115

Date/Time & Loc: 24 May 2023 @ 1000 hrs., Rehoboth Municipal Complex, 2<sup>nd</sup> floor Caucus Room 229 Rehoboth Ave. Rehoboth Beach, DE 19971

Join Microsoft Teams Meeting: Meeting ID: 243 690 532 190 Passcode: 3uiSyB

<u>Principle Attendees:</u> USACE, WMI, Rehoboth/Dewey/Bethany/South Bethany/Fenwick Officials, DNREC, ER&M, Walters, Tide, Seismic, OHI

Sign-in Sheet: Has everyone present signed in? Who is on the call? (Record Names)

#### Updated Dredge Schedule:

- RN Weeks went off site 5/20. Will not return.
- BEL & Mag on site and discharging to Dewey Beach WX pending.
- RB anticipating arriving May 31<sup>st</sup> (WX pending)

6/10/2023

6/2/2023

5/15/2023

Bethany


Outfalls

South Bethany

6/17/2023

6/5/2023

#### (USACE will be notified on any schedule changes)



6/27/2023

6/18/2023

5/30/2023

7/16/2023

6/24/2023

6/1/2023

17

16

15

- Friday 26<sup>th</sup>
  - Stop dredging at 00:00 (possible earlier due to WX)
  - Break down and consolidate equipment from 00:00 to 08:00
- Monday 29<sup>th</sup>
  - $\circ$   $\;$  Rebuild the line and prep equipment 18:00  $\;$
  - Resume dredging operations 18:00 and discharge in the late evening hours.
- <u>Rehoboth</u>
  - Staging area consolidated along the fence line
    - Leaving a lane for cars to loop around the lot.
    - We would like to open as much of the lot as possible
    - WMI staging on the beach will be b/w 158+00-160+50 (no access closures)
    - Walters Equipment staged on the beach just north of the ADA crossover.
      - With orange fencing and no access closures
- <u>Fenwick</u>
  - Equipment consolidated and secure with orange fence on either side of the Bayard St.
    - All access will be open
- <u>Surveys</u>
  - o Pre-shutdown surveys conducted on Fri morning
  - Post-shutdown surveys will be conducted on Monday morning
  - o Surveys of crossovers

#### Action Items since previous progress meeting:

- Dewey Beach Template. Submitted and approved
- RFP 0004 is in review by USACE.

- Mob of Fenwick Island completed
  - State made WMI aware no more equipment can be moved through this access
  - Damage to asphalt directly in front on vehicular beach access at north end of parking lot. Weeks will work with the state to coordinate payment for repairs
  - Fenwick Access (Southern project limits) will be used for Port-o-lets and fuel.
    - Could we have the matts at this access removed to prevent damage?
    - Would it be possible to cone off 4-5 spaces to ensure trucks can get to fuel cubes and bathrooms?
  - o Any additional equipment will be mobilization through S. Bethany access
    - WMI will make all parties aware when these activities are taking place.

| Rehoboth Beach BD Quantities              |               |         |  |  |
|-------------------------------------------|---------------|---------|--|--|
|                                           |               | Pay CYS |  |  |
| Before Dredge Quantity                    |               | 269,132 |  |  |
| 40+00 to 42+00 Post-Storm Refill Quantity |               | 7,415   |  |  |
| Repump 47+00 - 43+00                      |               | 10,572  |  |  |
|                                           | Totals        | 287,119 |  |  |
|                                           | Pad Accretion | 9,739   |  |  |
| Before Dredge Quantity minus accretion    |               | 277,380 |  |  |

| Rehoboth Beach Total Quantities            |               |         |  |
|--------------------------------------------|---------------|---------|--|
|                                            |               | Pay QTY |  |
| Rehoboth Beach - North End (47+00 - 26+00) |               | 196,432 |  |
| Rehoboth Beach - South End (47+00 - 65+00) |               | 71,059  |  |
| Pre-Storm to Post-Storm Ads 42+00 - 40+00  |               | 7,415   |  |
| Repump 47+00 - 43+00                       |               | 10,572  |  |
|                                            | Totals        | 285,477 |  |
|                                            | Pad Accretion | 9,739   |  |
| Before Dredge Quantity minus accretion     |               | 275,738 |  |

- Dewey surveys
  - o BD's to date: Sta. 134+00 to 169+23
  - $\circ~$  AD's to date: Sta. 152+00 161+00 & 166+00 169+23
    - Conducting ADs today for 162+00 165+00
    - Pad 147+00 -151+00
  - Current BD volume 184,963 yd<sup>3</sup>
  - Current AD Volume to Date: 97,731 yd<sup>3</sup>
- Fenwick BD Surveys
  - Sta. 00+00 to 55+00
    - BDs will be updated as needed
  - Current BD volume: 210,926 yd<sup>3</sup>

- Rehoboth Beach:
  - Subline Landing: 47+50
    - $\circ$   $\;$  Anticipated removal for June 1st weather pending
    - This line will be put in place in S. Bethany. WMI will make everyone aware of operations being conducted.
    - o Total Loads Delivered: 191
- > Dewey Beach:
  - Subline is laid at Sta 150+75. Currently discharging
  - Discharge Location: Top: 163+90 & Bottom: 163+00
  - Beach Access Closures: Van Dyke & Carson
  - BE Loads to Date (as of 7am): 22
  - RN Loads to Date (as of 7am): 2
  - MAG Loads to Date (as of 7am): 26
  - Total Loads Delivered to Date: 50

- Subline is laid at Sta. 27+50.
- Line was repaired and tested. Ready for operations after the Holiday.

#### **Crossovers**

- RFI-0004 was submitted regarding number of compaction test. In review by USACE
- Preparatory Phase:
  - Prep Meeting: TBD (prior to start-up)
  - ERM standing by to order materials until after the holiday.
  - Anticipating beginning work 2<sup>nd</sup> week in June.

### <u>Outfalls</u>

- WMI and Walters continue to ensure all outfalls/groins are protected with minimum of 5.0' of coverage.
- WMI and Walters continue to maintain the outfalls ends and ensure they are flowing.
- Initial meeting conducted yesterday (5/24)
- Walters completed VA. St outfall 5/19
  - o Survey onsite today
- Walters is currently conducting operations at the MD street outfall
  - Will complete after the holiday

#### **Structure Monitoring**

• Monitors are in place and collecting data in Fenwick, Dewey, and Rehoboth beaches.

## Environmental Concerns

- Bird monitoring surveys being conducted daily in Dewey and Fenwick
- No sighting of piping plovers to date. All Reports being submitted daily with QC report.
- Bird monitor will check both work sites to spec requirements.
- Dredge Drag heads are being inspected after every load. No MEC or Endangered wildlife reported to date.

#### <u>OHI (MEC)</u>

- OHI (MEC) Techs are onsite, working 3-8hr our shifts, conducting 24-hour coverage on both sites.
- Second team of Techs are onsite in Dewey until operations resume in Fenwick.
- Day box has 8 items in Rehoboth.
  - USACE OESS and OHI coordinated and witnessed the pick-up of all MEC from the day box on 5/24. Currently day box is empty.

- Began operations in Dewey removing post and rail fencing along the toe of dune.
- Preparatory Phase:
  - Prep Meeting: TBD

- Inspections for the month of May are at 100%
- Security at both locations 24hrs.
  - WMI will check all staging areas over the holiday to ensure security fence is intact.
- STDL is up to date. There are 1 deficiency.
  - Mirror ordered & arrived. Installing today

## Discuss other business, as appropriate:



# FY23 DE Coast Nourishment Rehoboth – Dewey – Bethany – S. Bethany & Fenwick Is. WEEKLY PROGRESS MEETING #12 Agenda

USACE Contract: Contract No. W912BU23C0002

**WMI Contract #:** 13220115

Date/Time & Loc: 24 May 2023 @ 1000 hrs., Rehoboth Municipal Complex, 2<sup>nd</sup> floor Caucus Room 229 Rehoboth Ave. Rehoboth Beach, DE 19971

Join Microsoft Teams Meeting: Meeting ID: 243 690 532 190 Passcode: 3uiSyB

<u>Principle Attendees:</u> USACE, WMI, Rehoboth/Dewey/Bethany/South Bethany/Fenwick Officials, DNREC, ER&M, Walters, Tide, Seismic, OHI

Sign-in Sheet: Has everyone present signed in? Who is on the call? (Record Names)

#### Updated Dredge Schedule:

- RN Weeks went off site 5/20. Will not return.
- BEL & Mag on site and discharging to Dewey Beach WX pending.
- RB anticipating arriving May 31<sup>st</sup> (WX pending)

6/10/2023

6/2/2023

5/15/2023

Bethany


Outfalls

South Bethany

6/17/2023

6/5/2023

#### (USACE will be notified on any schedule changes)



6/27/2023

6/18/2023

5/30/2023

7/16/2023

6/24/2023

6/1/2023

17

16

15

- Friday 26<sup>th</sup>
  - Stop dredging at 00:00 (possible earlier due to WX)
  - Break down and consolidate equipment from 00:00 to 08:00
- Monday 29<sup>th</sup>
  - $\circ$   $\;$  Rebuild the line and prep equipment 18:00  $\;$
  - Resume dredging operations 18:00 and discharge in the late evening hours.
- <u>Rehoboth</u>
  - Staging area consolidated along the fence line
    - Leaving a lane for cars to loop around the lot.
    - We would like to open as much of the lot as possible
    - WMI staging on the beach will be b/w 158+00-160+50 (no access closures)
    - Walters Equipment staged on the beach just north of the ADA crossover.
      - With orange fencing and no access closures
- <u>Fenwick</u>
  - Equipment consolidated and secure with orange fence on either side of the Bayard St.
    - All access will be open
- <u>Surveys</u>
  - o Pre-shutdown surveys conducted on Fri morning
  - Post-shutdown surveys will be conducted on Monday morning
  - o Surveys of crossovers

#### Action Items since previous progress meeting:

- Dewey Beach Template. Submitted and approved
- RFP 0004 is in review by USACE.

- Mob of Fenwick Island completed
  - State made WMI aware no more equipment can be moved through this access
  - Damage to asphalt directly in front on vehicular beach access at north end of parking lot. Weeks will work with the state to coordinate payment for repairs
  - Fenwick Access (Southern project limits) will be used for Port-o-lets and fuel.
    - Could we have the matts at this access removed to prevent damage?
    - Would it be possible to cone off 4-5 spaces to ensure trucks can get to fuel cubes and bathrooms?
  - o Any additional equipment will be mobilization through S. Bethany access
    - WMI will make all parties aware when these activities are taking place.

| Rehoboth Beach BD Quantities              |               |         |  |  |
|-------------------------------------------|---------------|---------|--|--|
|                                           |               | Pay CYS |  |  |
| Before Dredge Quantity                    |               | 269,132 |  |  |
| 40+00 to 42+00 Post-Storm Refill Quantity |               | 7,415   |  |  |
| Repump 47+00 - 43+00                      |               | 10,572  |  |  |
|                                           | Totals        | 287,119 |  |  |
|                                           | Pad Accretion | 9,739   |  |  |
| Before Dredge Quantity minus accretion    |               | 277,380 |  |  |

| Rehoboth Beach Total Quantities            |               |         |  |
|--------------------------------------------|---------------|---------|--|
|                                            |               | Pay QTY |  |
| Rehoboth Beach - North End (47+00 - 26+00) |               | 196,432 |  |
| Rehoboth Beach - South End (47+00 - 65+00) |               | 71,059  |  |
| Pre-Storm to Post-Storm Ads 42+00 - 40+00  |               | 7,415   |  |
| Repump 47+00 - 43+00                       |               | 10,572  |  |
|                                            | Totals        | 285,477 |  |
|                                            | Pad Accretion | 9,739   |  |
| Before Dredge Quantity minus accretion     |               | 275,738 |  |

- Dewey surveys
  - o BD's to date: Sta. 134+00 to 169+23
  - $\circ~$  AD's to date: Sta. 152+00 161+00 & 166+00 169+23
    - Conducting ADs today for 162+00 165+00
    - Pad 147+00 -151+00
  - Current BD volume 184,963 yd<sup>3</sup>
  - Current AD Volume to Date: 97,731 yd<sup>3</sup>
- Fenwick BD Surveys
  - Sta. 00+00 to 55+00
    - BDs will be updated as needed
  - Current BD volume: 210,926 yd<sup>3</sup>

- Rehoboth Beach:
  - Subline Landing: 47+50
    - $\circ$   $\;$  Anticipated removal for June 1st weather pending
    - This line will be put in place in S. Bethany. WMI will make everyone aware of operations being conducted.
    - o Total Loads Delivered: 191
- > Dewey Beach:
  - Subline is laid at Sta 150+75. Currently discharging
  - Discharge Location: Top: 163+90 & Bottom: 163+00
  - Beach Access Closures: Van Dyke & Carson
  - BE Loads to Date (as of 7am): 22
  - RN Loads to Date (as of 7am): 2
  - MAG Loads to Date (as of 7am): 26
  - Total Loads Delivered to Date: 50

- Subline is laid at Sta. 27+50.
- Line was repaired and tested. Ready for operations after the Holiday.

#### **Crossovers**

- RFI-0004 was submitted regarding number of compaction test. In review by USACE
- Preparatory Phase:
  - Prep Meeting: TBD (prior to start-up)
  - ERM standing by to order materials until after the holiday.
  - Anticipating beginning work 2<sup>nd</sup> week in June.

### <u>Outfalls</u>

- WMI and Walters continue to ensure all outfalls/groins are protected with minimum of 5.0' of coverage.
- WMI and Walters continue to maintain the outfalls ends and ensure they are flowing.
- Initial meeting conducted yesterday (5/24)
- Walters completed VA. St outfall 5/19
  - o Survey onsite today
- Walters is currently conducting operations at the MD street outfall
  - Will complete after the holiday

#### **Structure Monitoring**

• Monitors are in place and collecting data in Fenwick, Dewey, and Rehoboth beaches.

## Environmental Concerns

- Bird monitoring surveys being conducted daily in Dewey and Fenwick
- No sighting of piping plovers to date. All Reports being submitted daily with QC report.
- Bird monitor will check both work sites to spec requirements.
- Dredge Drag heads are being inspected after every load. No MEC or Endangered wildlife reported to date.

#### <u>OHI (MEC)</u>

- OHI (MEC) Techs are onsite, working 3-8hr our shifts, conducting 24-hour coverage on both sites.
- Second team of Techs are onsite in Dewey until operations resume in Fenwick.
- Day box has 8 items in Rehoboth.
  - USACE OESS and OHI coordinated and witnessed the pick-up of all MEC from the day box on 5/24. Currently day box is empty.

- Began operations in Dewey removing post and rail fencing along the toe of dune.
- Preparatory Phase:
  - Prep Meeting: TBD

- Inspections for the month of May are at 100%
- Security at both locations 24hrs.
  - WMI will check all staging areas over the holiday to ensure security fence is intact.
- STDL is up to date. There are 1 deficiency.
  - Mirror ordered & arrived. Installing today

## Discuss other business, as appropriate: